TOWN OF SNOW HILL

BYRD PARK FLOODING, STORMWATER, AND SUBSIDENCE ASSESSMENT

PRELIMINARY ENGINEERING REPORT



SEPT. 2022

DBF #0118A001.A01





 601 E. MAIN STREET, SUITE 100, SALISBURY, MD 21804-5021 • 410.543.9091
 1 PARK AVENUE, MILFORD, DE 19963 • 302.424.1441
 106 N. WASHINGTON STREET, SUITE 103, EASTON, MD 21601 • 410.770.4744 www.dbfinc.com

Prepared By:





BYRD PARK FLOODING, STORMWATER, AND SUBSIDENCE ASSESSMENT

TOWN OF SNOW HILL, WORCESTER COUNTY, MD

DBF #0118A001

CONTENTS

BYRD P	ARK FLO	ODING	STORMWATER, AND SUBSIDENCE STUDY	5
I.	Prelimi	nary Eng	ineering Report	5
١١.	PROJEC	T PLAN	NING	6
	Α.	Locatio	n	6
	В.	Enviror	mental Resources Present	6
	C.	Commu	unity Engagement	6
III.	Existing	g facilitie	s	7
	Α.	Locatio	n Map	7
	В.	History		7
	C.	Conditi	on of Existing Facilities	7
IV.	Need fo	or Projec	rt9	9
V.	Alterna	tives Co	nsidered10	C
	1.	Alterna	tive #1 – Maintenance of Existing Stormwater Management Facilities and	
		Installa	tion of Check Valves	C
		Α.	Description	C
		В.	Map10	C
		C.	Environmental Impact	C
		D.	Sustainability Considerations10	C
		E.	Cost Estimates1	1
		F.	Design Criteria1	1
		G.	Land Requirements1	1
		Н.	Potential Construction Problems1	1
	2.	Alterna	tive #2 – Re-grading Low Areas12	2
		Α.	Description12	2
		В.	Map12	2

	C.	Environmental Impact	
	D.	Sustainability Considerations	
	E.	Cost Estimates	
	F.	Design Criteria	
	G.	Land Requirements	
	Н.	Potential Construction Problems	
3.		native #3 – Construction of Stormwater Features (Bioswales, Vegetative ain Barrels)	
	A.	Description	14
	В.	Map	14
	C.	Environmental Impact	14
	D.	Sustainability Considerations	15
	E.	Cost Estimates	15
	F.	Design Criteria	16
	G.	Land Requirements	16
	Н.	Potential Construction Problems	16
4.	Alterr	native #4 – Canal Dam & Inline Check Valves	
	Α.	Description	
	В.	Map and Schematic	
	C.	Environmental Impact	
	D.	Sustainability Considerations	
	E.	Cost Estimates	
	F.	Design Criteria	
	G.	Land Requirements	
	Н.	Potential Construction Problems	
5.	Alterr	native #5 –Elevate Bulkheads & Raise Elevations Within the Park	
	Α.	Description	
	В.	Map	
	C.	Environmental Impact	
	D.	Sustainability Considerations	19
	E.	Cost Estimates	20
	F.	Design Criteria	20

		G.	Land Requirements	20
		Н.	Potential Construction Problems	20
VI.	Selectio	on of an	Alternative	21
	a.	Life Cyc	cle Cost Analysis	21
	b.	Non-M	onetary Factors	22
VII.	Propos	sed Proj	ject (Recommended Alternative)	23
	A.	Prelim	inary Project Design	23
	B.	Project	t Schedule	23
	C.	Permit	Requirements	23
	D.	Sustair	nability Considerations	24
	E.	Annua	l Operating Budget	24
VIII.	Conclu	sions an	d Recommendations	25
APPEN	DIX A – E	EXHIBITS	s	26
	EXHIBI	T 2.1 – V	ICINITY MAP	27
	EXHIBI	T 2.2 – L	OCATION MAP	28
	EXHIBI	T 3.1 – D	RAINAGE AREA MAP	29
	EXHIBI	Т 3.2 — Е	XISTING FACILITIES MAP	30
	EXHIBI	T 3.3 – E	XISTING PONDING EXHIBIT	31
	EXHIBI	T 3.4 – S	UBGRADE EXPLORATION EXHIBIT	31
	EXHIBI	T 4.1 – A	ERIAL IMAGERY	31
	EXHIBI	T 4.2 – F	LOODING PHOTOS	32
	EXHIBI	T 5.1 – A	LTERNATIVE #1	33
	EXIHIBI	T 5.2 - A	LTERNATIVE #2	34
	EXHIBI	T 5.3 - Al	LTERNATIVE #3	35
	EXHIBI	T 5.4 - Al	LTERNATIVE #4	36
	EXHIBI	T 5.5 - Al	LTERNATIVE #5	37
APPEN	DIX B – E	INVIRON	IMENTAL MAPPING	38
	CRITIC	AL AREA	MAPPING	39
	FEMA F	LOOD N	ЛАР	40
	WETLA	ND MAP	PPING	41
APPEN	DIX C – F	PRELIMI	NARY PROJECT COST ESTIMATES	42

APPENDIX D –MDE BROWNFIELDS FACT SHEET	.48
APPENDIX E – GEOTECHNICAL REPORT	.51

BYRD PARK FLOODING STORMWATER, AND SUBSIDENCE STUDY

I. PRELIMINARY ENGINEERING REPORT

This Byrd Park Flooding Evaluation has been prepared by Davis, Bowen & Friedel, Inc. (DBF) for the Town of Snow Hill (Town) located on the Pocomoke River in Worcester County, Maryland. The Town of Snow Hill has experienced increased flooding at the Byrd Park over the past couple of decades. The Town desires to regain and improve the functionality of the park and enhance the natural appeal of the park as a destination for locals and visitors. Current flooding patterns have resulted in significant areas of the park being unusable to the public and difficult to maintain.

In an effort to use this study to obtain funding, the report generally follows, although not strictly, the Interagency Memorandum for the recommended best practices for the development of Preliminary Engineering Reports dated January 16, 2013 as developed by US Department of Agriculture Rural Development, US Environmental Protection Agency, US Department of Housing and Urban Development, and the US Department of Health and Human Services.

II. PROJECT PLANNING

This report will review the available options to improve the park's drainage conditions, reduce the areas that experience flooding, and the frequency of flooding within Byrd Park. Currently the Town has witnessed flooding throughout the park and has experienced standing water remain for several days after significant storm events.

A. Location

The project is located in the Town of Snow Hill, Worcester County, Maryland. Byrd Park is located along the Pocomoke River on the west side of Snow Hill. A vicinity map is provided as Exhibit 2.1. A location map is provided as Exhibit 2.2. All exhibits are provided in Appendix A.

B. Environmental Resources Present

This project site is in an environmentally sensitive area. The project is located within the Resource Conservation Area (RCA) of the critical area. The entire project area is located within zone AE (7ft) on the FEMA floodplain maps. The project area contains Department of Natural Resources (DNR) identified riverine and palustrine wetlands.

There are no known protected lands located in the vicinity of the project. There are no known National Register of Historic Places located in the vicinity of the project. There are no known Maryland Historic Trust (MHT) preservation easements located in the vicinity of the project.

Environmental mapping including Critical Area, Floodplain, and Wetlands, is provided as Appendix B.

The following section provides a brief discussion of each of the environmental resources and their effect on the project:

- Critical Area: Critical area permitting, and mitigation requirements will depend on the proposed improvements. Most improvements are within the Critical Area Boundaries, but most do not increase impervious area within the park.
- Floodplains: Proposed improvements will take into consideration the park location in the 100-year flood plain.
- Wetlands: Proposed improvements will minimize impacts to wetlands.

C. Community Engagement

The Town of Snow Hill has undertaken the project to improve the experience of residents using the park. Community input will be obtained at multiple stages during the project planning process, at milestones as determined by the Town.

III. EXISTING FACILITIES

Byrd Park is approximately 17.3 acres, most of which is maintained grass fields. The park contains 2 boat ramps, approximately 2,500 LF of pavement and gravel roads, 2 basketball courts, a playground, and several large structures. There are a series of existing drainage features on the site, The park is split by a large drainage canal that drains to the Pocomoke River, this canal is tidal. The area of the park to the southwest of the canal has a series of manmade drainage ditches and culverts. The area to the northeast of the canal has several existing stormwater features. There is a grass field located to the southwest of the park that is Town property, and within the scope of this study. It does not contain any drainage facilities and is regularly inundated with ponding water. Exhibit 3.1 shows the existing drainage area map. The park is maintained by the Town of Snow Hill's Department of Public Works. The major existing park facilities are shown on the map provided in Exhibit 3.2.

A. Location Map

Vicinity and Location maps are included as Exhibits 2.1 and 2.2.

B. History

The Byrd Park was part of the Pocomoke River marshland before being filled with sediment acquired from channel maintenance of the Pocomoke River in the 1930s. The park was founded during the 1930s. There has been speculation that the park was used as a dump and burn site at some point. Based on soil and groundwater samples taken on the site there is substantial evidence that this likely occurred. The park has not been used as dump or burn site for many decades.

The Maryland Department of the Environment has completed phase 1 & 2 Brownfields reports in April 2004, and May 2005 respectively. The fact sheet for these is included in Appendix D.

Ground water test results were found to be outside of State drinking water limits, as such it cannot be used for that purpose. However, the test results were within state limits to be around and only requires remediation if used for consumption. The samples were taken from the superficial aquifer, the town water supply wells are not within this aquifer but it is recommended that further studies take place to monitor a potential leaking aquifers. The subsurface geotechnical report is included in Appendix E.

C. Condition of Existing Facilities

The park experiences regular flooding during storm events. The flooding results in standing water in remaining for several days throughout the park. The two boat ramps are located at either end of the park riverfront. Each boat ramp has been found to flood during storm surges. Each boat ramp than traps water behind it leading to longer lasting flooding. The stretch of grass located behind the bulkhead along northeast edge of the

park appears to flood frequently. This may be due to water penetrating the bulkhead or water being trapped behind the bulkhead during flooding events. Flooding has been noted along the edges of roads within the park at several locations. The multiple grass fields and the playground area on the southwest of the park have been found to pond water at varying levels of severity. The more severely affected areas having 6" or more of ponding remaining for a week or longer.

The existing stormwater feature located in the northwest portion of the site appears to have a clogged drainpipe and seems to infiltrate at an inadequate rate. The main drainage feature of the park is a small canal running north-south splitting the park. This feature has several ditches and swales branching off throughout the western portion of the park. These features are affected by tidal influence. The two pavilions located on the western portion of the site drain to these ditches. The existing storm culvert and catch basin located south of the playground area was found to be clogged and filled with dirt and debris.

There is an existing boardwalk located along the northwest portion of the park. The older sections of this boardwalk are aged and warped to varying degrees and should be considered for replacement to provide ADA accessibility.

Topographic survey and geotechnical investigations were performed for the entire park, please refer to Exhibit 3.3, Existing Ponding Exhibit, showing areas with low elevations and areas of flooding. Also please refer to Exhibit 3.4, Subgrade Exploration Exhibit, showing areas where trash/refuse were encountered from when the park was used as a dump facility.

It was questioned whether some of the flooding occurring in the park was due to ground subsidence experiences as a result of the park being used as a dump site in the past. It is likely that some natural material compaction and subsidence has occurred due to the park's historical usage. However, we could not locate historical topographical data precise enough to perform a useful comparison. Based on data available, a comparison was made between the park topography in 2014 and 2022. During this 8-year period no substantial land subsidence was observed. Despite the parks past use as a dump/burn spot, it is not anticipated that additional significant land subsidence will occur in the future. This data does not disprove any land subsidence that may have occurred prior to 2014. However, it does indicate that the land has been stable for the past 8-year period. Should the Town ever decide to make roadway or structural improvements over the historical dump area shown on Exhibit 3.4, the structural capacity of the existing soils would have to be considered and tested to determine any required remediation/stabilization.

IV. NEED FOR PROJECT

This park was historically utilized by many residents on a regular basis. The Town currently owns and maintains a significant amount of infrastructure in the park, including community gathering locations, playground equipment, sports and recreational facilities, and river access points within the park. Due to the flooding and drainage failures that have worsened over the years, the park usage has decreased significantly. Improving the drainage of the park will help increase park usage and improve the quality of life for residents of the Town. Exhibit 4.1 contains two aerial images of the park in January 2022, please note the extensive water coverage throughout the park. Exhibit 4.2 contains two images of flooding taken at the park in January 2022. Both exhibits can be found in Appendix A.

V. ALTERNATIVES CONSIDERED

The following section will review the alternatives considered to alleviate the current flooding issues.

1. Alternative #1 – Maintenance of Existing Stormwater Management Facilities and Installation of Check Valves.

A. Description

There are several existing stormwater management features onsite that are clogged and failing to drain. This alternative recommends the cleaning of the drainpipes and catch basins as well as the installation of check valves on the 5 discharge pipes located throughout the park, 3 discharging to the river and 2 discharging to the canal. This will help reduce the influence of tidal waters and the rate of debris collecting within the pipes. However, this will only help reduce the flooding where the existing stormwater facilities exist. There are some sections on the west side of the park that will be largely unaffected by this alternative.

B. Map

Exhibit 5.1.1 highlights the locations of the existing stormwater/storm drain facilities and their outfall pipes.

C. Environmental Impact

This alternative will improve drainage of the park to some extent, however, it will not eliminate the flooding issues. Environmental Impacts of implementing this alternative will be negligible since the storm drainage facilities are already in-place. The total impervious area will remain the unchanged.

D. Sustainability Considerations

i. Water and Energy Efficiency

This alternative does not change any water or energy efficiency.

ii. Green Infrastructure

This alternative does not introduce any additional green infrastructure to the park.

iii. Climate-related Considerations

The threat of sea level rise and an increase frequency of storm surges could result more intense flooding at Byrd Park. While this alternative will improve the drainage situation for the existing conditions, it does not provide significant resiliency to potential future conditions.

iv. Other

There are no other sustainability considerations for this alternative.

E. Cost Estimates

The cost estimate is provided in Appendix C. A summary is provided below.

-					
	Parameter	Cost			
	Construction Costs	\$15,015.00			
	Non-Construction Costs	\$2,730.00			
	Annual Operations &	\$1500.00			
	Maintenance Costs				

Table 5.1 – Alternative 1 Cost Estimate Summary

F. Design Criteria

This alternative does not include any design criteria beyond minor site plan preparation to show the scope of work and provide minimum acceptance criteria.

G. Land Requirements

This alternative does not require any additional land.

H. Potential Construction Problems

This alternative does not have any anticipated potential construction problems.

2. Alternative #2 – Re-grading Low Areas

A. Description

This alternative would consist of re-grading the low-lying areas within the park that have been found to pond water. This includes the regrading/raising of some sections of the existing roads in the park, which would consist of milling and overlaying of pavement to eliminate the ponding witnessed on the roads under current conditions.

B. Map

Exhibit 5.2.1 contains a map showing low elevation areas and areas of known ponding.

C. Environmental Impact

This alternative will improve drainage area and decrease flooding but does not impact the surrounding environment. The type and amount of impervious cover will not change due to the land regrading or paving of the existing roads.

D. Sustainability Considerations

i. Water and Energy Efficiency

This alternative does not change any water or energy efficiency.

ii. Green Infrastructure

This alternative does not introduce any additional green infrastructure to the park.

iii. Climate-related Considerations

This alternative does not include any additional climate related considerations. This alternative would result in less flooding and could be considered as an improvement to park resiliency from an accessibility standpoint but does not provide a significant increase to future sea level rise impacts.

i. Other

There are no other sustainability considerations for this alternative.

E. Cost Estimates

The cost estimate is provided in Appendix C. A summary is provided below.

Table 5.2.1 – Alternative 2 Cost Estimate Summary				
Parameter	Cost			
Construction Costs	\$38,390.00			
Non-Construction Costs	\$6,980.00			
Annual Operations & Maintenance Costs	\$1,000.00			

F. Design Criteria

This alternative does not include any significant design criteria beyond minor site plan preparation to show the scope of work and provide minimum acceptance criteria.

G. Land Requirements

This alternative does not have any known additional land requirements.

H. Potential Construction Problems

This alternative does not have any anticipated potential construction problems.

3. Alternative #3 – Construction of Stormwater Features (Bioswales, Vegetative Buffers, and Rain Barrels)

A. Description

This alternative assesses the implementation of stormwater management (SWM) Environmental Site Design (ESD) and Best Management Practices (BMPs) to improve storm water drainage from quantity and quality standpoints. The Town could perform improvements to the existing drainage swales located on the western side of the park, at the existing pavilions, creation of vegetative buffers along the shorelines, and introduction of rain barrels.

Improvements to drainage bioswales would include minor re-grading of the existing swales to allow the planting of native species of plants that can survive being flooded for periods of time. This alteration would also require a change in maintenance, specifically these swales should no longer be mowed and instead be allowed to grow throughout the year. This should improve the capacity of the existing drainage features and help dry the surrounding areas.

Vegetative buffers would include the planting of native species that thrive in muddier soils. These plantings would take place along the eastern bulkhead and other areas that remain wet days after a storm event. These areas should no longer be mowed and allowed to grow year-round. The introduction of these buffers would help dry out surrounding areas.

Rain barrels offer a low-cost method to provide minor stormwater storage capacity for the existing pavilions, this would help reduce the amount of water ponding around these facilities. The captured water could then be repurposed for landscaping irrigation, or simply released after the storm has passed.

The Town has prior commitments from the recently completed Proposed Extension of Boardwalk project in Sturgis Park. To fulfill critical area mitigation requirements, the Town must plant the equivalent of approximately 3200 square feet (sf) of planting mitigation, the design intent for that project was to have a portion or all plantings be located at Byrd Park. It is recommended that during the creation of bioswales or vegetative buffers, the Town considers using plants that meet Critical Area planting mitigation standards to meet the requirements.

B. Map

Exhibit 5.3.2 contains a map showing proposed locations of vegetative swales, vegetative buffers, and rain barrels.

C. Environmental Impact

This alternative improves the existing ditches soil cover which ranges from bare soil to maintained grass, and the increase in native plants will have positive environmental impacts to the surrounding areas. Native shoreline plants tend to improve infiltration, offer increased pollutant filtering, and are more attractive to local pollinators (birds, bees, butterflies, etc.).

D. Sustainability Considerations

i. Water and Energy Efficiency

This alternative does not significantly change water or energy efficiency, but rain barrels can improve water usage efficiency for landscaping irrigation purposes.

ii. Green Infrastructure

This alternative will result in the improvement of existing drainage ditches with green infrastructure devices, and the introduction of rain barrels and vegetative buffers.

iii. Climate-related Considerations

This alternative does not include any additional climate related considerations. This alternative would result in less flooding and could be considered as an improvement to park resiliency from an accessibility standpoint but does not provide a significant increase to future sea level rise impacts.

iv. Other

There are no other sustainability considerations for this alternative. However, implementation of bioswales, shoreline buffers, and rain barrels could be utilized by local schools as an educational awareness and training tool for learning about environmentally friendly "green" infrastructure and their positive impacts on the environment.

E. Cost Estimates

The cost estimate is provided in Appendix C. A summary is provided below.

Parameter	Cost
Construction Costs	\$30,145.50
Non-Construction Costs	\$5,401.00
Annual Operations & Maintenance Costs	\$1,000.00

Table 5.3.1 - Alternative 3 Cost Estimate Summary

F. Design Criteria

This alternative does not include any design criteria beyond minor site plan preparation to show the scope of work and provide minimum acceptance criteria.

G. Land Requirements

This alternative will require some areas of the park currently not being used due to being wet and muddy to be converted to planted areas. The tradeoff being that surrounding areas should dry become dryer.

H. Potential Construction Problems

This alternative does not have any anticipated potential construction problems.

4. Alternative #4 – Canal Dam & Inline Check Valves

A. Description

This alternative assesses the option of installing a concrete wall with multiple pipe penetrations underneath the existing vehicle bridge crossing the canal. The pipe penetrations would have inline check valves installed to allow flow out of the park during low tide and keep the river from entering the canal during high tide and storm surges. An overflow weir, beneath the height of the bridge will likely be required to allow extreme storm events to drain from the park. A trash rack is recommended to be included to reduce the maintenance required.

B. Map and Schematic

Exhibit 5.4.1 contains a map showing the proposed location of the canal dam.

C. Environmental Impact

This alternative will reduce the amount of standing water within the canal and dry adjacent areas. It will not affect sections of the park that do not drain to the canal.

D. Sustainability Considerations

i. Water and Energy Efficiency

This alternative does not change any water or energy efficiency.

ii. Green Infrastructure

This alternative does not include any green infrastructure.

iii. Climate-related Considerations

This alternative does not include any significant, long-term climate-related considerations, but would assist with maintaining normal water level in the canal during high tide and storm surges.

iv. Other

There are no other sustainability considerations for this alternative

E. Cost Estimates

The cost estimate is provided in Appendix C. A summary is provided below.

Table 5.4.1 – Alternative 4 Cost Estimate Summary

Parameter	Cost
Construction Costs	\$144,375.00
Non-Construction Costs	\$26,250.00
Annual Operations & Maintenance Costs	\$1,000.00

*This cost estimate does not include any modifications to the existing vehicular bridge although none are anticipated.

F. Design Criteria

Design criteria would include hydraulic analysis of the proposed dam to determine proper elevations, hydraulic capacity of the pipes, and structural integrity of the overall device. Site plans and details would be prepared by a professional engineering firm to show the scope of work and provide minimum construction and acceptance criteria.

G. Land Requirements

This alternative does not have any known land requirements.

H. Potential Construction Problems

This alternative would require the check valves to be adequately sized to allow flow out of the canal during storm events. An overflow weir will need to be at the appropriate elevation to reduce the chance of any flooding.

5. Alternative #5 – Elevate Bulkheads & Raise Elevations Within the Park

A. Description

This alternative assesses the option of increasing the height of the bulkheads, and raising the park elevations. Based on available information from FEMA, the park is in a flood zone AE with an elevation of 7.2-7.3. The average elevation of the park bulkheads is 1.80, elevations throughout the park varies from 2.25 to 1.50. Based on this information it would not be feasible to raise the bulkhead and park elevations high enough to eliminate all flooding. However, raising the elevations would improve the flooding situation.

B. Map

Exhibit 5.5.1 contains a map denoting the existing bulkhead elevations.

C. Environmental Impact

This alternative will have a neutral impact on the surrounding environment. By raising the elevation of the park there will be an increase in stormwater runoff to adjacent sites. Depending on the permit process for such a project, additional stormwater management devices may be required to mitigate this.

D. Sustainability Considerations

i. Water and Energy Efficiency

This alternative does not change any water or energy efficiency.

ii. Green Infrastructure

A project of this magnitude would allow for potential design and implementation of various green infrastructure types, including permeable paving, rain gardens, bioswales, shoreline protection buffers, etc.

iii. Climate-related Considerations

This alternative would significantly improve the climate-related resiliency of the park.

iv. Other

There are no other sustainability considerations for this alternative

E. Cost Estimates

The cost estimate is provided in Appendix C. A summary is provided below.

Table 5.5.1	- Alternative 5	Cost Estimate	Summary
-------------	-----------------	---------------	---------

Parameter	Cost
Construction Costs	\$2,660,625.00
Non-Construction Costs	\$491,250.00
Annual Operations & Maintenance Costs	\$10,000.00

*Due to the nature of this alternative, the current construction material and labor market fluidity, and the multitude of potential unknown construction problems involved, this cost estimate may be inaccurate by 25 - 50%

F. Design Criteria

This alternative will require major site plan preparation for design, permitting and construction, and require extensive permitting of various design criteria and environmental impacts to wetlands, waterways, floodplain, Critical Area, etc.

G. Land Requirements

This alternative does not have any known land requirements.

H. Potential Construction Problems

There are several existing structures within the park including several pavilions, a gazebo, a building, basketball courts, and a playground. It would take a significant amount of time and cost to raise or replace these. The existing bulkhead has two boat ramps which will have to be reconstructed as well.

VI. SELECTION OF AN ALTERNATIVE

a. Life Cycle Cost Analysis

Present worth cost analysis for the alternatives was completed using the following technique.

 $PW = PW_{construction costs} + PW_{non-construction costs} + PW_{0\&M} - PW_{Salvage}$

$$PW_{0\&M} = A_{0\&M} \left(\frac{(1+i)^n - 1}{i(1+i)^n} \right)$$
$$PW_{Salvage} = \frac{F_{Salvage}}{(1+i)^n}$$

a. PW = present worth A = annuity F = future value i = the real federal discount rate (-0.3%)n = the term of analysis (30 years)

The present worth of the alternatives is summarized in the table below.

	Alternative 1	Alternative 2	Alternative 3	Alternative 4	Alternative 5
Present Worth of Construction Costs (PW _{Construction} _{Costs})	\$15,015.00	\$38,390.00	\$30,146.00	\$144,375.00	\$2,660,625.00
Present Worth of Non-Construction Costs (PW _{Non-} construction costs)	\$2,730.00	\$6,980.00	\$5,481.00	\$26,250.00	\$491,250.00
Annuity of O&M (A _{O&M})	\$1,500.00	\$1,000.00	\$1,000.00	\$1,000.00	\$10,000.00
Present Worth of O&M (PW _{O&M})	\$0	\$0	\$0	\$0	\$0
Future Value of Salvage (F _{Salvage})	\$0	\$0	\$0	\$0	\$0
Present Worth of Salvage (PW _{Salvage})	\$0	\$0	\$0	\$0	\$0
Total Present Worth (PW)	\$64,906.15	\$76,810.77	\$67,067.77	\$202,065.77	\$3,466,282.68

Based on the above present worth analysis, Alternatives 1 through 4 would be the recommended options. It should be noted that no single alternative will eliminate the flooding within the park completely. We recommend stating with option 1 and continuing through Alternative 4 as funding will allow. Additional action should be taken if flooding/drainage issues persist.

b. Non-Monetary Factors

Non-monetary factors such as improving the diversity of the park's vegetation with native plantings, as well as how effective the alternative is estimated to be at reducing flooding across the park were considered.

VII. PROPOSED PROJECT (RECOMMENDED ALTERNATIVE)

A. Preliminary Project Design

The recommended course of action is to proceed with Alternative 1 initially. Alternative 1 is primarily maintenance and improving the existing facilities. However, this alternative alone will not resolve the flooding problems across the park. After the completion of Alternative 1 it is recommended that the Town analyze the situation and continue to Alternative 2 if desired. Alternative 2 will include re-grading the existing low spots within the park to avoid ponding.

If flooding still occurs than the issue is does not stem from poor grading, but instead a lack of stormwater management/drainage capabilities. Alternatives 3 and 4 each include stormwater management or stormwater drainage facilities that would increase the resilience of the parks facilities to mitigate flooding. Alternative 3 is significantly cheaper, as it includes low-tech methods of altering existing ditches and wet areas with the trade off being these areas will permanently be vegetation, thus reducing the total 'free space' of the park. Alternative 4 includes the installation of a hard structure under an existing vehicular bridge and is more expensive but will significantly reduce the effect of tidal water within the park canal area.

B. Project Schedule

It is recommended that the town pursue funding for improvements to the park and dependent on the amount of funding available, proceed sequentially with as many alternatives as desired. This will result in a long project schedule as the new drainage situation will need to be assessed after the completion of each alternative. It is anticipated that Alternatives 1 and 2 could be designed, permitted, bid and constructed in 12 – 18 months, once funding is acquired.

C. Permit Requirements

The projects will require numerous permits at the local, County, State, and Federal levels, including but not limited to various agencies within the Maryland Department of the Environment (MDE) including the Wetlands and Waterways, Floodplain Management, Worcester County Soil Conservation District, and the Critical Area Commission. Upon acquisition of all permits, the project will receive final approval from the Town of Snow Hill and all funding agencies prior to bidding and construction.

- D. Sustainability Considerations
 - *i. Water and Energy Efficiency* Energy efficiency will not be affected by this project.

ii. Green Infrastructure

Alternative 3 includes the creation of green infrastructure within the park via bioswales, and vegetative buffer areas.

iii. Other No other known considerations were noted.

E. Annual Operating Budget

i. Income

This park is owned and operated by the Town of Snow Hill. It is maintained by the Public Works Department.

ii. Annual O&M Costs

Any additional operation and maintenance costs created by this project will be manageable and budgeted by the Town.

iii. Debt Repayments

Debt repayments will be based on the amount of funding the Town receives and chooses to utilize. This will be dependent on the number of alternatives chosen for implementation.

iv. Reserves

Debt Service Reserve

To be determined based on funding options available.

Short-Lived Asset Reserve

Short lived assets for the project would include replacement of check valves.

Table 7.2: Short-Lived Assets

Description	Qty.	Unit Price	Total Cost	Replacement Period (Years)	Annual Cost
Check Valves	5	\$350	\$1,750	10	\$175
Total Annual Reserve Amount					\$175.00

v. Short-Lived Assets

The short-lived assets for the recommended alternatives would primarily consists of check valves. These costs are projected to add up to \$175 annually.

VIII. CONCLUSIONS AND RECOMMENDATIONS

Based on consideration of the alternatives listed above, this report recommends starting with Alternative 1, repairing and improving the existing stormwater management facilities. It can not be stated that this alternative alone will fix the flooding issues currently experienced at the park. It is recommended that the Town analyze the situation after completing alternative 1, and if desired to continue with alternative 2, then alternative 3, and finally Alternative 4. Alternative 5 is not recommended due to the immeense costs of raising the existing bulkheads, as well as the potential construction problems faced by raising the existing buildings and structures.

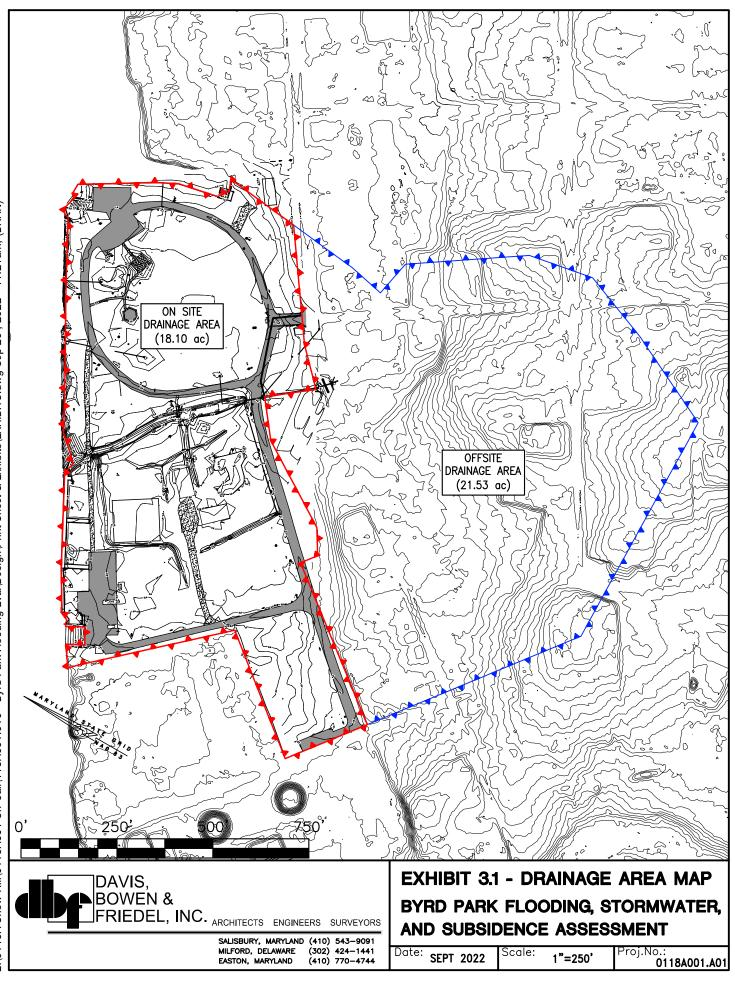
APPENDIX A – EXHIBITS

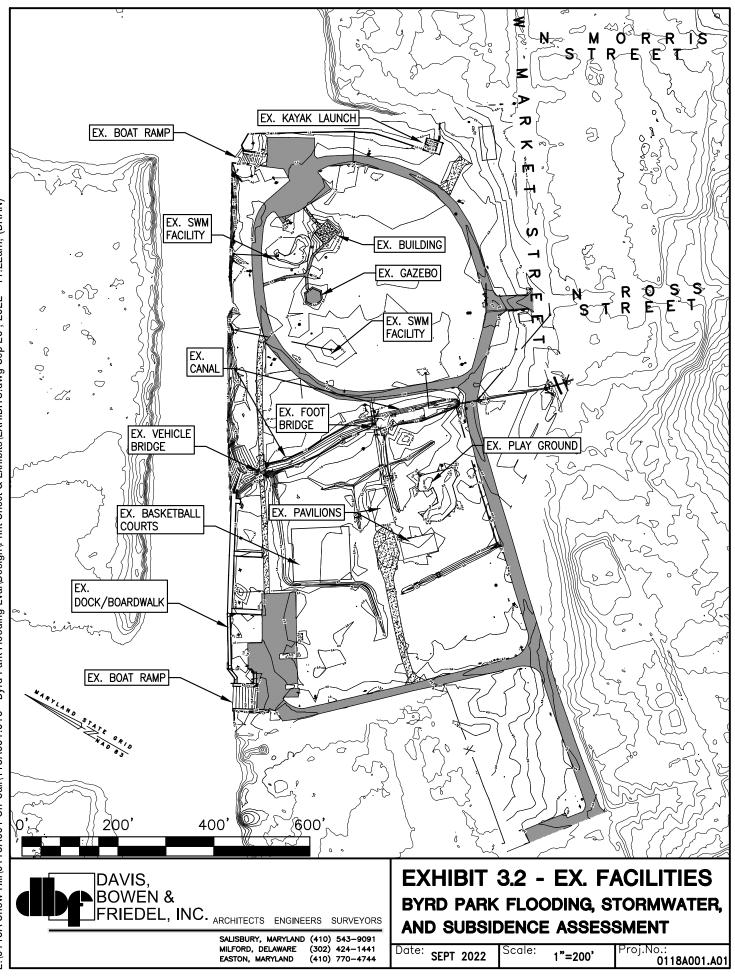


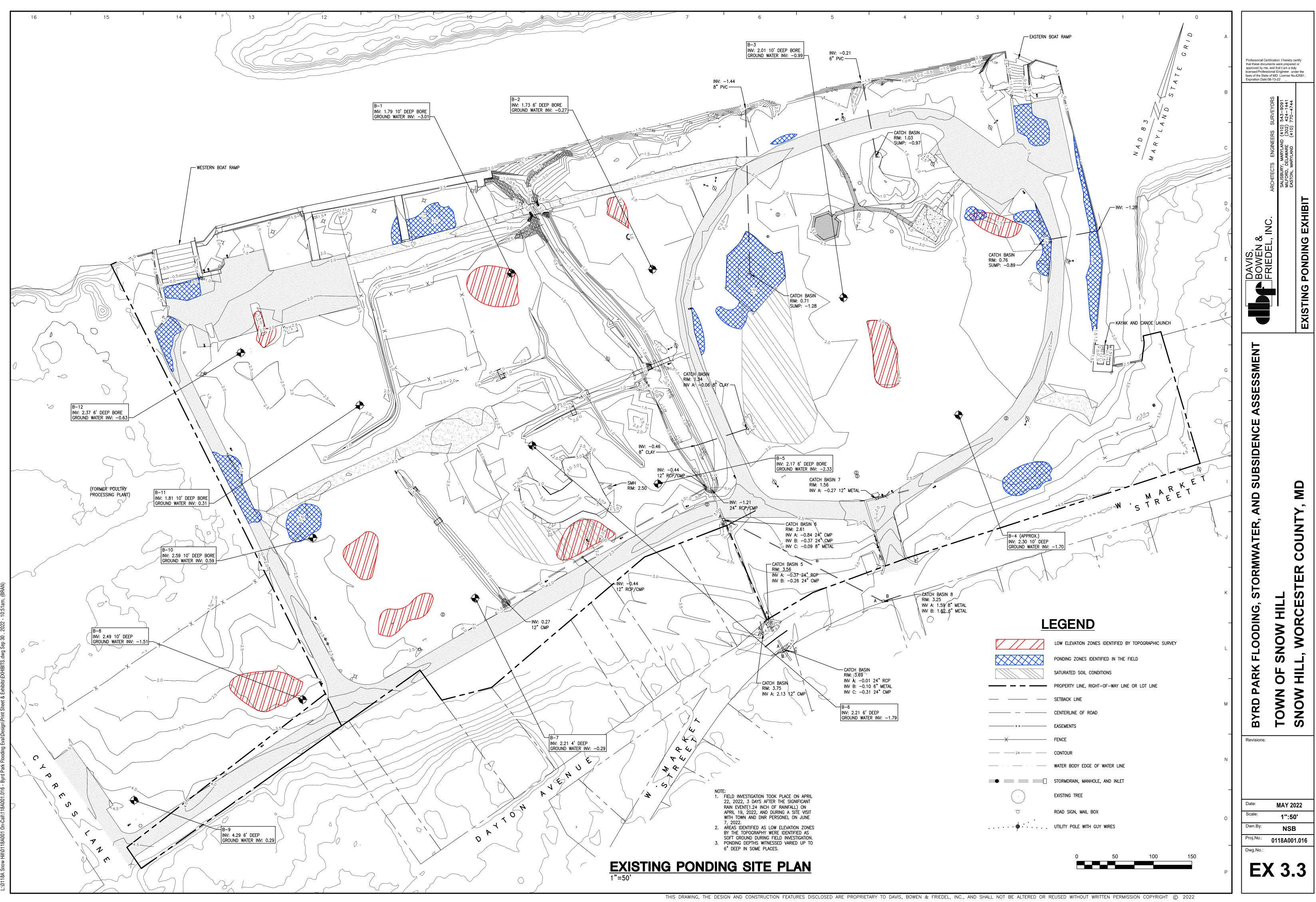


Scale:

1"=2000'







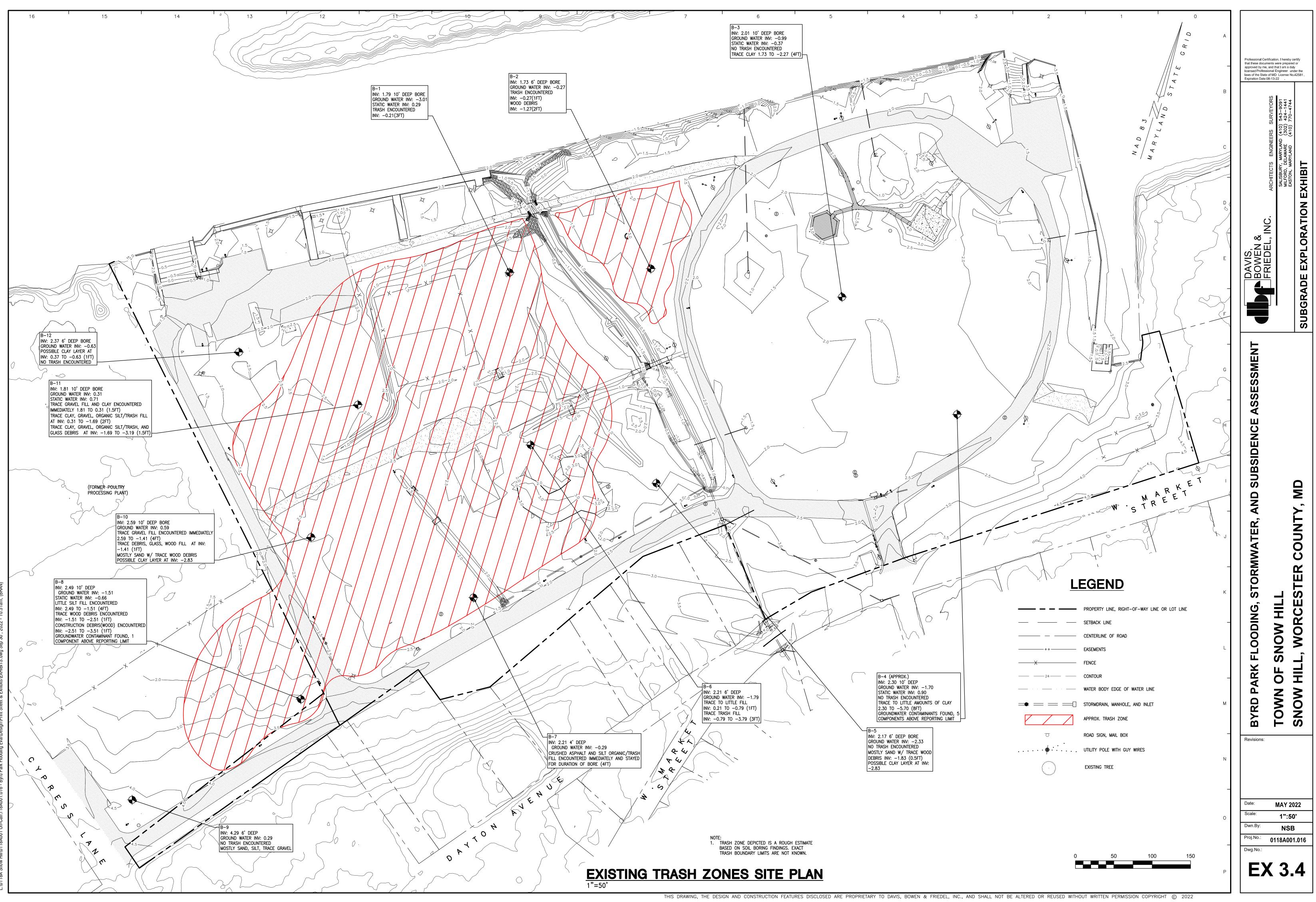




IMAGE 1: AERIAL IMAGERY OF PARK IN JANUARY 2022



IMAGE 2: AERIAL IMAGERY OF PARK IN JANUARY 2022



EXHIBIT 4.1 - AERIAL IMAGERY BYRD PARK FLOODING, STORMWATER, AND SUBSIDENCE ASSESSMENT

 SALISBURY, MARYLAND
 (410)
 543-9091

 MILFORD, DELAWARE
 (302)
 424-1441

 EASTON, MARYLAND
 (410)
 770-4744

Date: SEPT 2022 Scale

Scale: NOT TO SCALE Proj.No



IMAGE 3: DOCUMENTED PONDING/FLOODING IN JANUARY 2022



IMAGE 4: DOCUMENTED PONDING/FLOODING IN JANUARY 2022



EXHIBIT 4.2 - FLOODING PHOTOS BYRD PARK FLOODING, STORMWATER, AND SUBSIDENCE ASSESSMENT

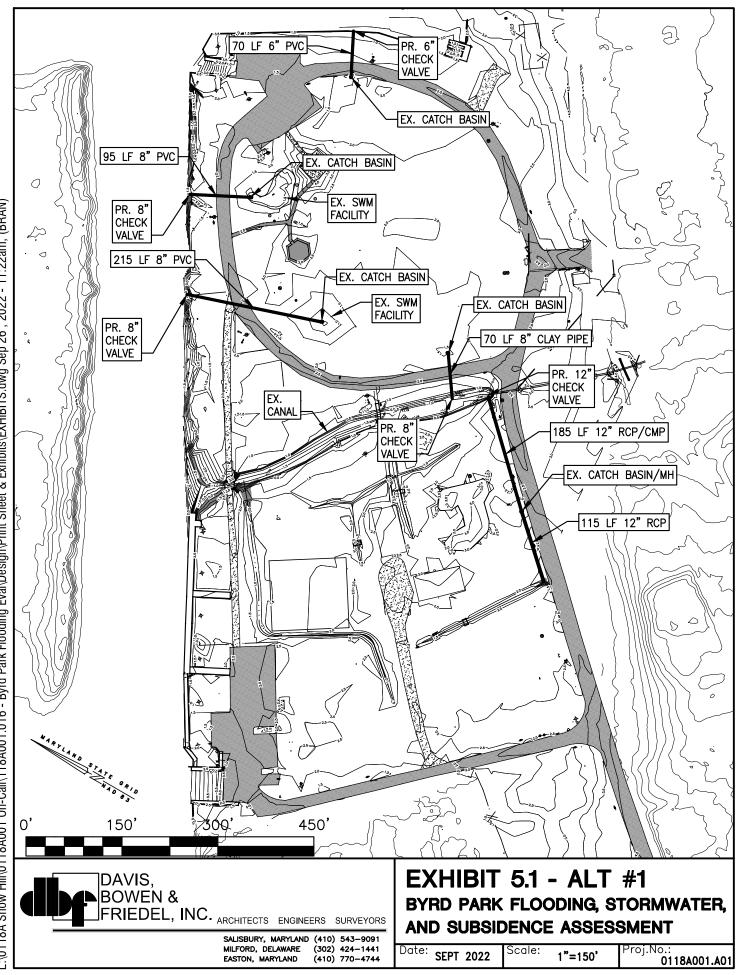
 SALISBURY, MARYLAND
 (410)
 543-9091

 MILFORD, DELAWARE
 (302)
 424-1441

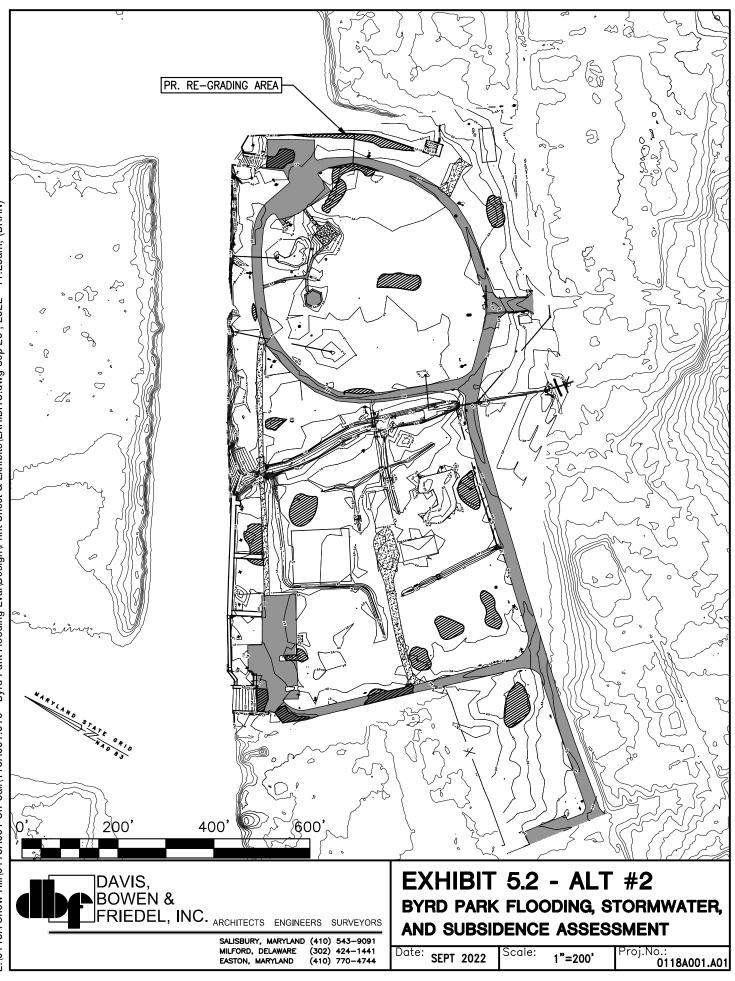
 EASTON, MARYLAND
 (410)
 770-4744

Date: SEPT 2022 Scale: NOT TO SCALE

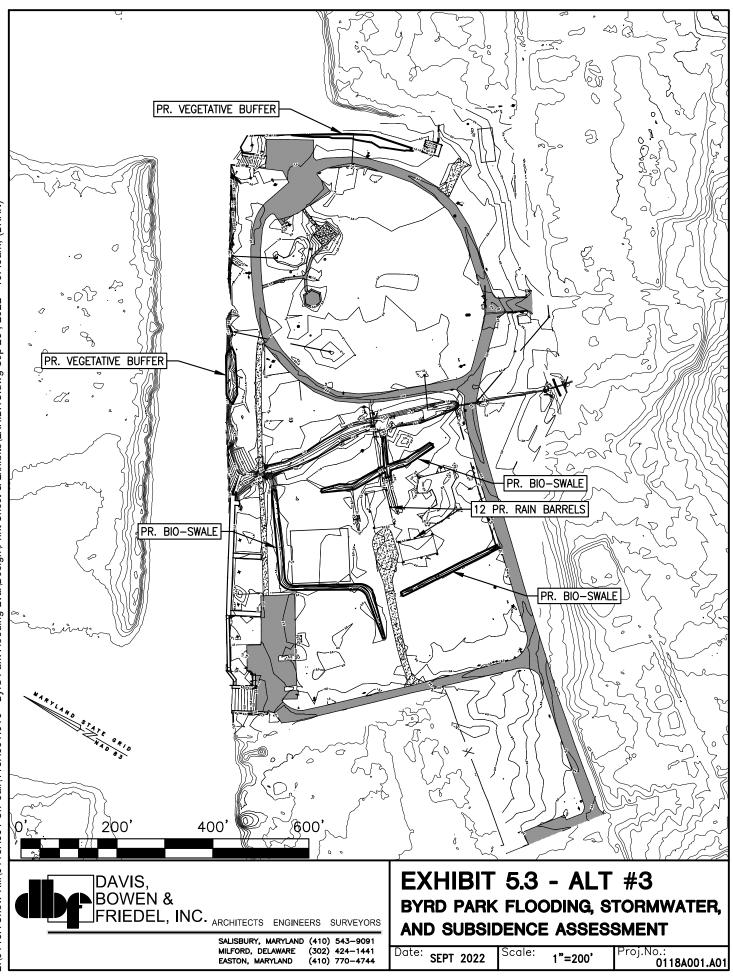
roj.No.: **0118A001.A01**



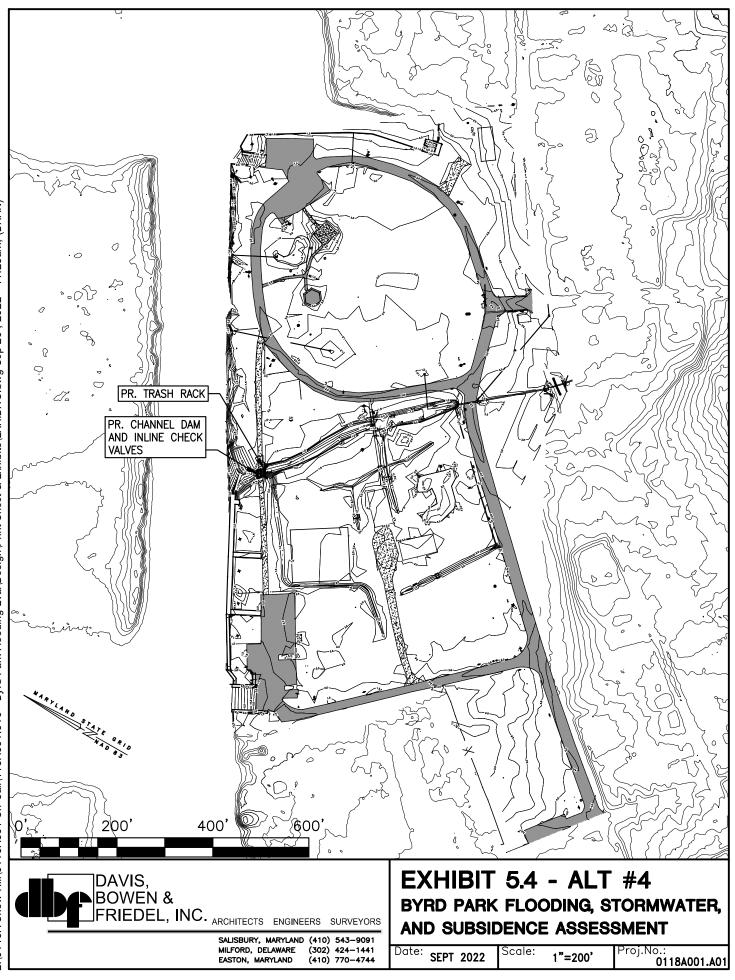
-::0118A Snow Hill(0118A001 On-Call\118A001.016 - Byrd Park Flooding Eval\Design\Print Sheet & Exhibits\EXHIBITS.dwg Sep 26 , 2022 - 11:22am, (BRAN)

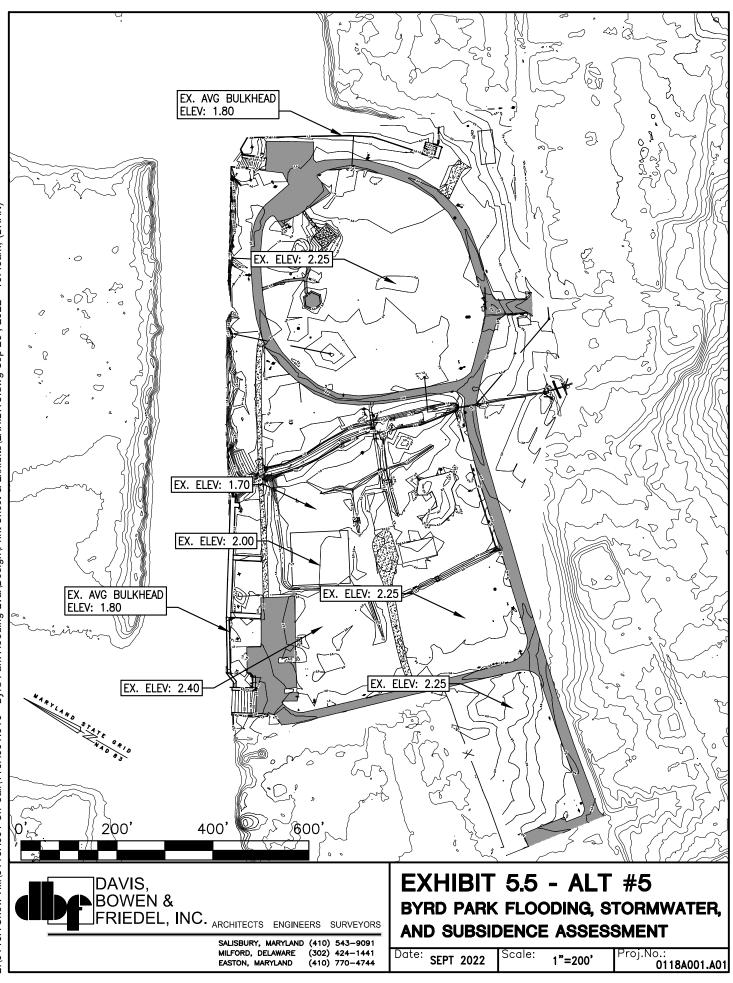


L:\0118A Snow Hill\0118A001 On-Call\118A001.016 - Byrd Park Flooding Eval\Design\Print Sheet & Exhibits\EXHIBITS.dwg Sep 26 , 2022 - 11:23am, (BRAN)

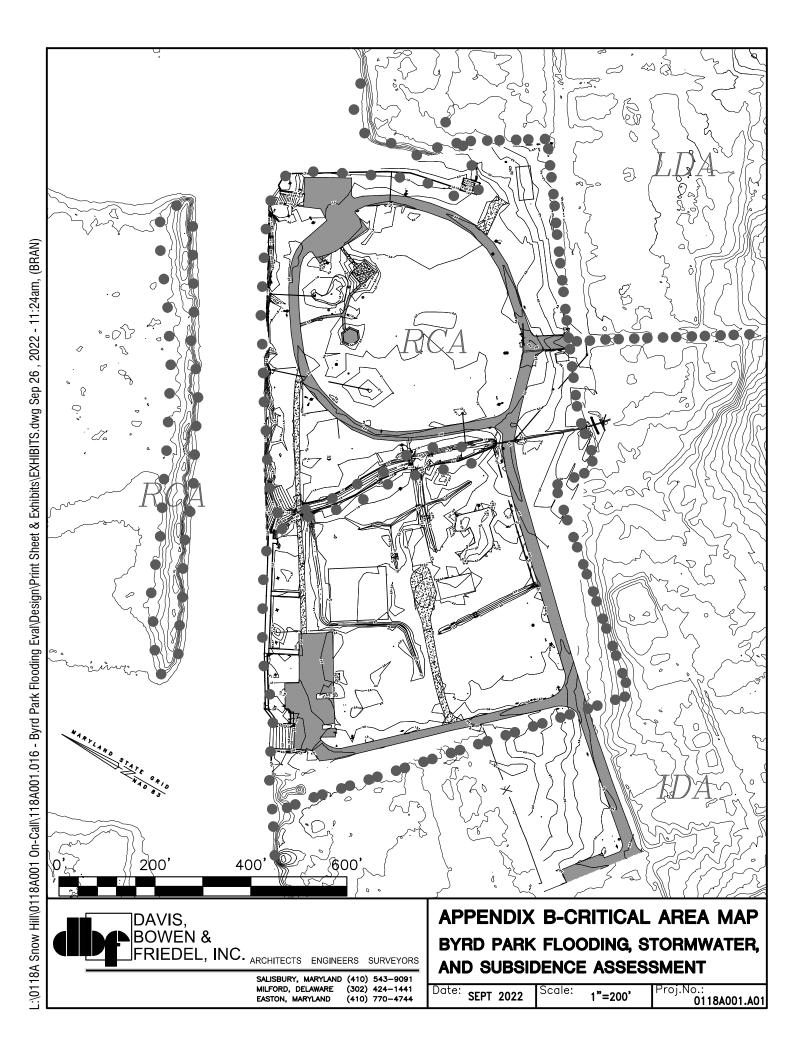


L:\0118A Snow Hill\0118A001 On-Call\118A001.016 - Byrd Park Flooding Eval\Design\Print Sheet & Exhibits\EXHIBITS.dwg Sep 28 , 2022 - 10:45am, (BRAN)





APPENDIX B - ENVIRONMENTAL MAPPING

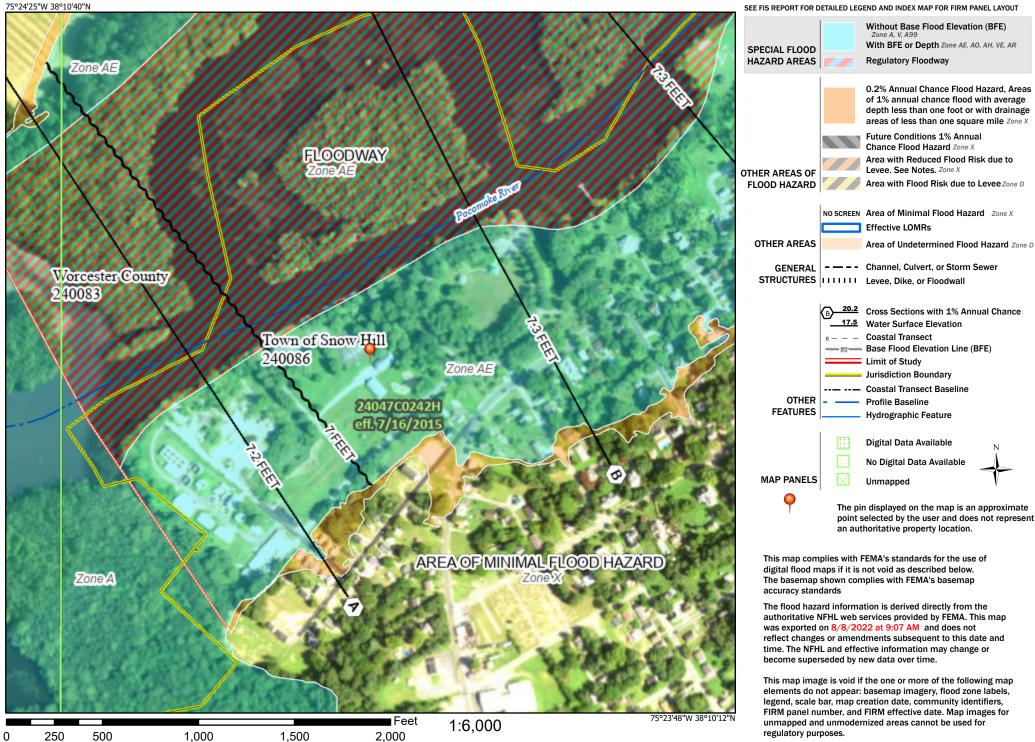


National Flood Hazard Layer FIRMette



APPENDIX B

Legend



Basemap: USGS National Map: Orthoimagery: Data refreshed October, 2020



L:\0118A Snow Hill\0118A001 On-Call\118A001.016 - Byrd Park Flooding Eval\Design\Print Sheet & Exhibits\EXHIBITS.dwg Sep 26 , 2022 - 11:24am, (BRAN)

APPENDIX C – PRELIMINARY PROJECT COST ESTIMATES

Byrd Park Flooding Stormwater, and Subsidence Assessment Budgetary Cost Estimate (Alternative #1) DBF# 0118A001.016

September 2022

Maintenance of Existing Stormwater Management Facilities and Installation of Check Valves.

Item	Units	Quantity	Unit Price	Totals
Ex. Inlet Structures and Stormdrain Cleaning	LF	700	\$15.00	\$10,500.00
Furnish and Install Proposed Check Valves	EA	5	\$500.00	\$2,500.00
		\$650.00		
			Instruction Sub-Total	
			Contingency @ 10%	\$1,365.00
			& Permitting @ 10%	
	Constru	\$1,365.00		
		\$17,745.00		

Byrd Park Flooding Stormwater, and Subsidence Assessment Budgetary Cost Estimate (Alternative #2) DBF# 0118A001.016

September 2022

Re-grading Low Areas

Item	Units	Quantity	Unit Price	Totals
Pavement Overlay Operations	SY	600	\$30.00	\$18,000.00
Re-Grading Low-Lying Areas	SY	3200	\$5.00	\$16,000.00
		\$900.00		
			Instruction Sub-Total	
			Contingency @ 10%	\$3,490.00
	Surveying	, Engineering	& Permitting @ 10%	\$3,490.00
	Constru	\$3,490.00		
		\$45,370.00		

Byrd Park Flooding Stormwater, and Subsidence Assessment Budgetary Cost Estimate (Alternative #3) DBF# 0118A001.016

September 2022

Item	Units	Quantity	Unit Price	Totals
Vegetative Swales	LF	1300	\$12.00	\$15,600.00
Rain Barrels	EA	12	\$500.00	\$6,000.00
Vegetative Buffers	SY	300	\$15.00	\$4,500.00
		Mobilization @ 5%	\$1,305.00	
			nstruction Sub-Total Contingency @ 10%	+ ,
	Surveying	Engineering	& Permitting @ 10%	\$2,740.50
	Constru	ction Admin.	\$2,740.50	
			TOTAL	\$35,626.50

Construction of Stormwater Features (Bioswales, Vegetative Buffers, and Rain Barrels)

Byrd Park Flooding Stormwater, and Subsidence Assessment Budgetary Cost Estimate (Alternative #4) DBF# 0118A001.016

September 2022

Channel Dam & Inline Check Valves

Item	Units	Quantity	Unit Price	Totals
Check Dam Structure & Trash Rack	LS 1		\$125,000.00	\$125,000.00
		\$6,250.00		
		\$131,250.00		
		Conting	ency & Legal @ 10%	\$13,125.00
	Surveying	, Engineering	& Permitting @ 10%	\$13,125.00
	Constru	\$13,125.00		
			TOTAL	\$170,625.00

Byrd Park Flooding Stormwater, and Subsidence Assessment Budgetary Cost Estimate (Alternative #5) DBF# 0118A001.016

September 2022

Item Units Quantity Unit Price Totals Raising Bulkhead \$875,000.00 LF 700 \$1,250.00 LS Raising Park Elevations \$1,500,000.00 \$1,500,000.00 1 Mobilization @ 5% \$43,750.00 **Construction Sub-Total** \$2,418,750.00 Contingency & Legal @ 10% \$241,875.00 Surveying, Engineering & Permitting @ 10% \$241,875.00 Construction Admin. & Inspection @ 10% \$241,875.00 Bond Closing \$7,500.00 TOTAL \$3,151,875.00

Elevate Bulkheads & Raise Elevatios Within the Park

APPENDIX D -MDE BROWNFIELDS FACT SHEET



Facts About...

Byrd Park (Brownfields Site)

Site Location

Byrd Park is located along the Pocomoke River in the northwestern corner of Snow Hill, Worcester County, Maryland. The Park is 15-acres in size and lies approximately five feet above the Pocomoke River. Surface features include two playgrounds, one basketball court, a boat ramp, fishing and picnic areas, flat open grasslands, two open-air pavilions, and two small buildings for concessions and restrooms. Residential neighborhoods to the east and south, industrial properties to the west, and the Pocomoke River to the north surround Byrd Park.

Site History

Prior to the 1930s Byrd Park was part of the Pocomoke River marshland. In the 1930s, sediments derived from channel maintenance of the Pocomoke River were placed in this area as fill creating the land that became the Park.

According to representatives of the Town of Snow Hill, dumping and burning allegedly occurred within the footprint of Byrd Park from the 1920s into the 1940s. However, these representatives did not know the nature and extent of the materials that were allegedly disposed there. There is no State or regulatory file history regarding this alleged former dump.

Environmental Investigations and Actions

Based on a request from the Town of Snow Hill, the Maryland Department of the Environment (MDE) personnel toured the Park on April 1, 2004. A Phase I Brownfields report was completed on July 11, 2004. Although evidence of the dump/burn area was not identified, MDE recommended sampling to further investigate the alleged disposal area to justify the ongoing recreational use of the property. On July 6, 2004 MDE collected soil and groundwater samples at the Park. The results were presented in the Phase II Brownfields report completed on May 17, 2005. Analytical results from the soil and groundwater samples confirmed evidence of past disposal practices at the location. The results revealed the presence of some semi-volatile organic compounds, all below Maryland State concentration standards.

Current Status

Results from the analytical assessment support the continued use of Byrd Park for recreational activities.

Planned or Potential Future Action

There are no planned future remedial actions for this site.



Facility Contacts

Kim Lemaster	Maryland Department of the Environment Federal Superfund Division	410-537-3440
--------------	--	--------------

Last Update: November 21, 2006



APPENDIX E – GEOTECHNICAL REPORT



JOHN D. HYNES & ASSOCIATES, INC.

Geotechnical and Environmental Consultants Monitoring Well Installation **Construction Inspection and Materials Testing**

March 31, 2022

Joshua Taylor Davis, Bowen & Friedel, Inc. 601 East Main Street, Suite 100 Salisbury, Maryland 21804

Re: Report of Limited Subsurface Evaluation and Geotechnical Consulting Services Byrd Park Project Snow Hill, Maryland Project No.: JDH-10/22/122

Dear Mr. Taylor:

John D. Hynes & Associates, Inc. has completed the limited subsurface exploration and geotechnical consulting services at the above referenced property located on Ball Park Road in Snow Hill, Maryland. The services were performed in general accordance with our contract dated December 15, 2020. We understand that the purpose of the work was to identify shallow soil types, identify the presence of landfill debris, observe the location of groundwater, and to evaluate groundwater quality at the site.

Hynes & Associates drilled 12 soil borings and collected soil samples for logging the soil profiles. In addition, Hynes & Associates installed six temporary monitoring wells and collected six groundwater samples for laboratory testing.

Hynes & Associates appreciates the opportunity to be of service to you. If you have any questions regarding this report or if we may be of further assistance, please contact our office.

Respectfully, JOHN D. HYNES & ASSOCIATES, INC.

Richard D. Rhoads Project Geologist

RDR: JDH/kc

Kelly Childs Fore: John D. Hynes President



REPORT OF LIMITED SUBSURFACE EVALUATION AND GEOTECHNICAL CONSULTING SERVICES

BYRD PARK PROJECT SNOW HILL, MARYLAND

PREPARED FOR DAVIS, BOWEN & FRIEDEL, INC.

MARCH 31, 2022 PROJECT NO.: JDH-10/22/122



TABLE OF CONTENTS

PAGE

PURPOSE AND SCOPE	
EXISTING SITE CONDITIONS	
PROJECT CHARACTERISTICS	
FIELD EXPLORATION AND STUDY	Ĩ
SUBSURFACE CONDITIONS	2
GROUNDWATER SAMPLING AND TESTING	2
REMARKS	1
APPENDIX	ļ



PURPOSE AND SCOPE

The subsurface exploration study was performed to evaluate the subsurface conditions with respect to the following:

- 1. Soil and groundwater conditions at the boring locations selected by Davis, Bowen & Friedel, Inc.;
- 2. Evaluate for the presence of buried fill associated with a historic landfill at the project site; and
- 3. Test groundwater for the presence of semi-volatile organics (SVOC) at 6 locations.

The boring logs present the estimated (visual) soil classifications in accordance with the USCS soil classification system. Refer to the boring log sheets in the Appendix for the subsurface conditions at each boring location.

EXISTING SITE CONDITIONS

As shown on the Project Location Map (Drawing JDH-10/22/122-A) in the Appendix, the project is located on the north side of Ball Park Drive in Snow Hill, Maryland. At the time of our exploration work, the majority of the project site was in a grass covered recreational park. The project is located in a predominantly residential area. Topographically, the project site is relatively flat, but slopes gently down to the adjoining Pocomoke River to the northwest.

PROJECT CHARACTERISTICS

The proposed project involves a flood evaluation of the existing park. The work completed by Hynes & Associates was one of the components of the flood evaluation.

FIELD EXPLORATION AND STUDY

In order to determine the nature of the subsurface conditions at the site, 12 test borings designated as B-1 through B-12, were drilled at the approximate locations shown on our Boring Location Plan (Drawing No.: JDH-10/22/122-B) in the Appendix. The borings were drilled to depths of 5 to 10 feet below existing grade using a hand auger (shallow borings) and a track-mounted 7822 Geoprobe drill rig. Temporary monitoring pipes were constructed at 6 boring locations to facilitate the collection of water quality samples.

A brief description of our field procedures is included in the Appendix. The results of all boring and sampling operations are shown on the boring logs.

Samples of the subsurface soils were examined by our engineering staff and were visually classified in accordance with the Unified Soil Classification System (USCS). The estimated USCS descriptions and symbols appear on the description column of the boring logs, and a key to the system's nomenclature is provided in the Appendix of this report. Also included are reference sheets which define the USCS terms and symbols used on the boring logs.

We note that the test boring records represent our interpretation of the field data based on visual examination. Indicated interfaces between materials may be gradual.



SUBSURFACE CONDITIONS

Referring to the boring logs, at the ground surface we encountered between 6 to 12 inches of organic bearing soil at the boring locations. Approximately 36 inches of organic soil was encountered at location B-5. Other thicknesses of organic bearing soils, or other materials may be encountered at other locations on site.

Below the organic bearing soil horizon, the soils layers were visually classified in accordance with the USCS classification system. We encountered layers of SAND (SP), low silt SAND (SP-SM), Silty SAND (SM), SAND and SILT (SM-ML), Clayey SILT (ML), organic SILT (OL), and PEAT (Pt) in the test borings. Where encountered, the PEAT was typically observed at the bottom of the soil borings.

We, also, encountered 3 to 6 feet of fill material at 7 of the boring locations (B-1, B-2, B-6, B-7, B-8, B-10, and B-11). The fill included up to 5 ft. of soil overlying 1 to 4 feet thick layers of household trash (glass and plastic) and construction debris (rock, brick and concrete). The boring locations where fill was encountered may be within the former landfill that was previously located at the project site. Refer to the Boring Location sketch: Drawing JDH-10/22/122-B in the Appendix.

Groundwater was encountered at depths ranging from approximately 1.5 to 4.8 feet during drilling operations. Groundwater elevations may vary at other times during the year depending upon the amount of local precipitation and the extent of local surface development. Groundwater levels will change in response to tidal fluctuations.

GROUNDWATER SAMPLING AND TESTING

To evaluate groundwater, Hynes & Associates installed temporary monitoring wells at 6 boring locations to facilitate the collection of groundwater samples. In accordance with our discussions with the Worcester County Health Department, well permits were not required for the temporary wells. The wells were installed to depths of approximately 6 feet. The temporary monitoring pipes were constructed using 1-inch diameter PVC screen (5 feet) and solid casing. Well locations were selected by Davis, Bowen & Friedel, Inc. The temporary wells were installed at boring locations B-1, B-3, B-4, B-8, B-10 and B-11. See the *Boring Location Sketch: Drawing JDH-10/22/122-B* in the Appendix for the approximate locations of the temporary monitoring wells.

One groundwater sample was collected from each temporary well. The water samples were designated B-1, B-3, B-4, B-8, B-10 and B-11. The water samples were collected using low flow sampling techniques. Prior to collecting the water samples, approximately 10 well volumes (0.5 gallons) of water was purged from each well. The purge water was discharged to the ground surface. The 6 water samples were tested for semi-volatile organic compounds (SVOCs) using EPA Method 8270 at the Phase Separation Science laboratory. After collecting the water sample, the temporary wells were abandoned in accordance with State of Maryland requirements.

Results of the testing indicated that 12 chemical compounds were detected in sample B-4 and one chemical compound was detected in sample B-8. SVOC chemical compounds were not detected in the other 4 water samples that were tested. A summary of the laboratory test results is presented in the *Laboratory Data – Groundwater* Table included in the Appendix.

Of the 13 different chemical compounds that were detected in the 2 water samples, 5 compounds detected in sample B-4 are higher than Maryland Department of the Environment (MDE) Cleanup Guidelines for potable water. The 5 compounds were Benzo(a)anthracene, Benzo(a)pyrene, Benzo(b)flouranthene, Bibenz(a,h)anthracene and Indeno(1,2,3-c,d) Pyrene. None of the other compounds identified in the water samples were higher than the MDE



Guidelines for potable water. Laboratory results and corresponding MDE Guidelines are summarized in the Table in the Appendix. The laboratory report of analysis is, also, included in the Appendix.

We note that MDE publishes Cleanup Guidelines for potable (drinking water) groundwater. The shallow groundwater at the site is not used for drinking water. Clean-up guidelines for non-potable groundwater are not published by MDE. It is the opinion of Hynes & Associates that the laboratory results be forwarded to MDE for review.

REMARKS

This report has been prepared solely and exclusively for Davis, Bowen & Friedel, Inc. to provide guidance to design professionals for the Byrd Park project located in Snow Hill, Maryland. It has not been developed to meet the needs of others, and application of this report for other than its intended purpose could result in substantial difficulties. The Consulting Engineer cannot be held accountable for any problems which occur due to the application of this report to other than its intended purpose. This report in its entirety should be attached to the project specifications.

These analyses are, of necessity, based on the concepts made available to us at the time of the writing of this report, and on-site conditions, surface and subsurface that existed at the time the exploratory borings were drilled. Further assumption has been made that the limited exploratory borings, in relation both to the areal extent of the site and to depth, are representative of conditions across the site.

Our professional services have been performed, our findings obtained and our recommendations prepared in accordance with generally accepted engineering principles and practices.



APPENDIX

- 1. Investigative Procedures
- 2. Project Location Map
- 3. Boring Location Plan
- 4. Boring Logs
- 5. Laboratory Data-Groundwater Table
- 6. Laboratory Report of Analysis
- 7. Unified Soil Classification Sheet
- 8. Field Classification Sheet
- 9. Important Information Sheet



INVESTIGATIVE PROCEDURES

HAND AUGER SOIL TEST BORINGS

Test borings were conducted using a hand auger. The auger is manually advanced by rotating the shaft of the auger. The auger is withdrawn at short intervals for inspection of soils collected in the auger head. Soil samples are taken when soil conditions are noted to change. The soil descriptions for each boring are presented on the boring logs in the Appendix.

SOIL TEST BORINGS

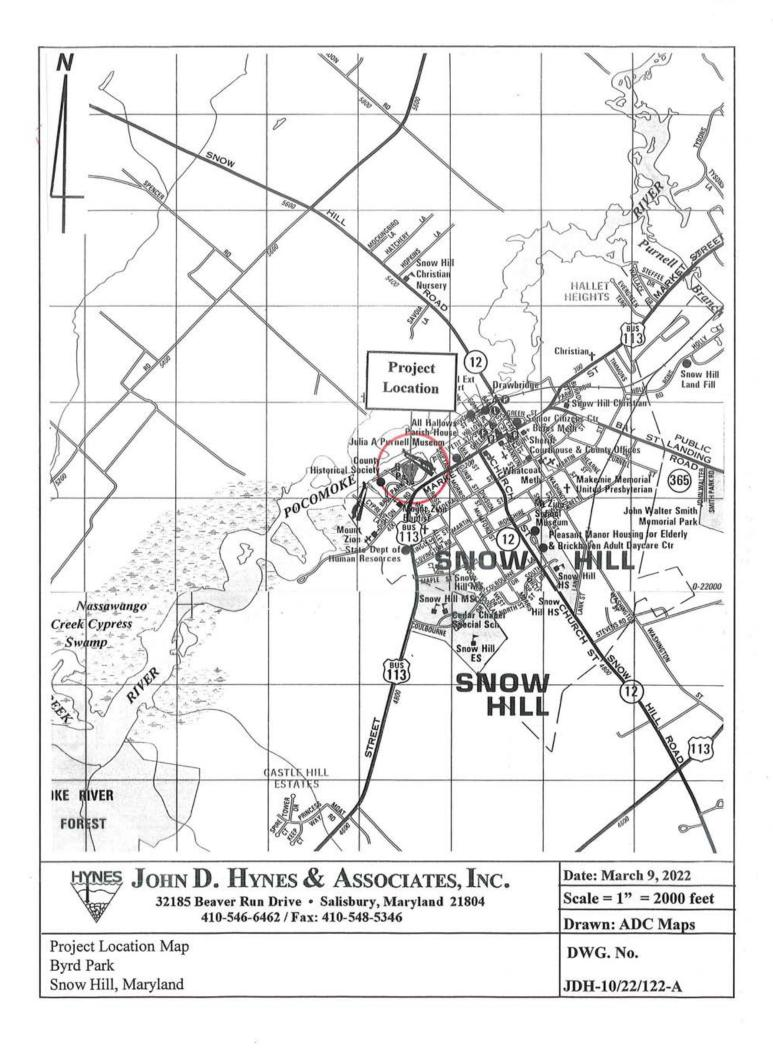
Soil drilling and sampling operations were performed in accordance with ASTM Specification D-1586. The borings were advanced by mechanically turning continuous hollow stem auger flights into the ground. At regular intervals, samples were obtained with a standard 1.4 inch I.D., 2.0 inch O.D. splitspoon sampler. The sampler was first seated 6 inches to penetrate any loose cuttings and then driven an additional foot with blows of a 140-pound hammer falling 30 inches. The number of hammer blows required to drive the sampler the final foot is the "Standard Penetration Resistance". The penetration resistance, when properly evaluated, is an index to the soil's strength, density and behavior under applied loads. The soil descriptions and penetration resistances for each boring are presented on the Test Boring Records in the Appendix.

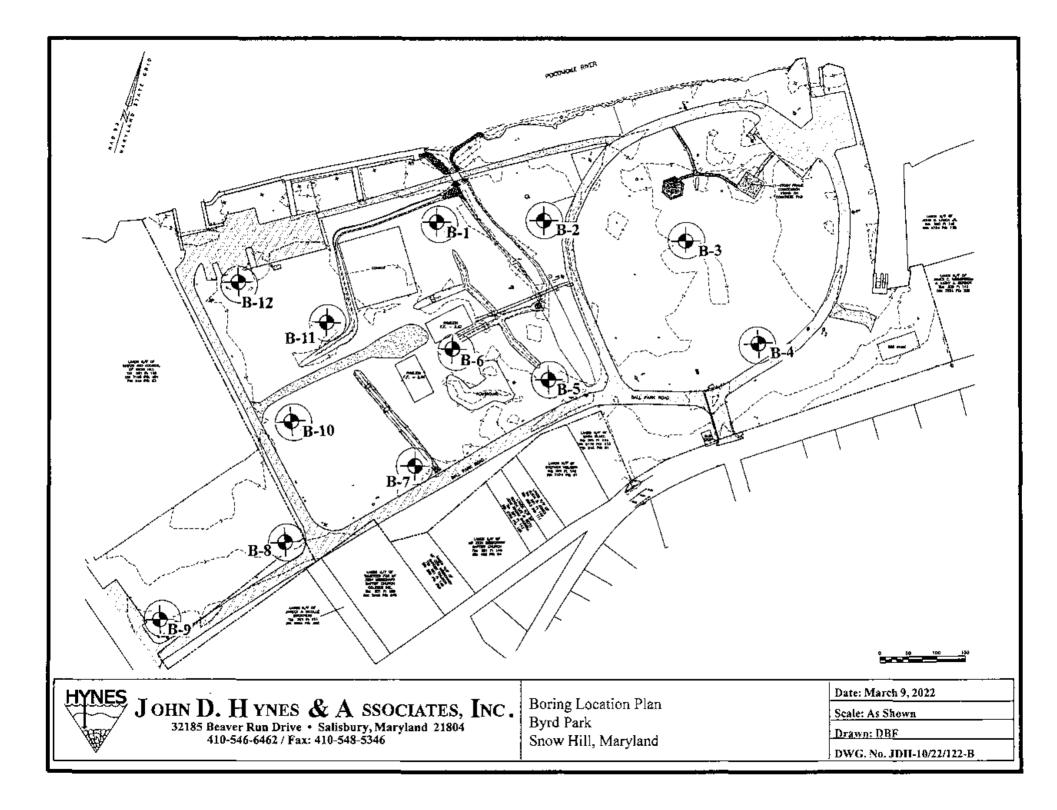
SOIL CLASSIFICATION

Soil classifications provide a general guide to the engineering properties of various soil types and enable the engineer to apply his past experience to current problems. In our investigation, jar samples obtained during drilling operations are examined in our laboratory and visually classified by the geotechnical engineer in accordance with ASTM Specification D-2488. The soils are classified according to the USDA or Unified Classification System (ASTM D-2487). Each of these classification systems and the in-place physical soil properties provides an index for estimating the soil's behavior.

SIEVE ANALYSIS TEST

Gradational analysis tests were performed to determine the particle size and distribution of the samples tested. The grain size distribution of soils coarser than a No. 200 sieve is determined by passing the sample through a standard set of nested sieves. The percentage of materials passing the No. 200 sieve is determined by washing the material over a No. 200 sieve. These tests are in accordance with ASTM D-421, D-422 and D-1140. The results are presented in the Appendix to our report.





	нүй	ES HYNES & Associates		LC)G OF	BORIN	IG B-1 (Page 1 of 1)
	601 Ea: Snov	, Bowen & Friedel, Inc. st Main Street, Suite 100 v Hill, Maryland 21804 Byrd Park Project ct No.: JDH-10/22/122	Date Completed: Logged By: Drilled By: Drilling Method: Total Depth:	: March 2, 20) : E. Cross : B. Walters : HSA (Geopr : 10 fest) (DP)	······································
Depth in Feet	Surf. Elev. 1,79	DESCRIPT	ION	GRAPHIC	SSSN	Sample	REMARKS
- 1-	- 1.79 .79	Brown to gray, saturated, fine to with little silt, trace clay, trace g	o medium SAND, ravel (fill)		SM	1	Scale 1" ~ 2.25 feet Approximately 12 inches of organic bearing soil was encountered at the ground surface. Groundwater was encountered at 4.8
3-	21 1.21 2.21	Brown to gray, saturated, fine to and SILT, with trace clay, trace organic silt (trash, glass, plastic	gravel, trace		SM-ML	3	feet during drilling operations. At completion, water was at 1.5 feet. Laboratory Test Results Sample No. 2 From 1 to 2 feet
5-	3.21	Dark brown, saturated, Peat					Sleve Analysis Sieve Passing
-	4.21 5.21						Size % 3/8" 100 No. 4 99.3 No. 10 97.6 No. 20 91.5
-	6.21				PT	4	No. 40 75.6 No. 60 49.3 No. 100 26.7 No. 200 17.8
-	7.21						Natural Moisture = 20.1%
-	8,21 9,21	Boring terminated at 10 feet.					···· ···
	10.21						
-	11.21 12.21						
- 15							

	HYNI	S HYNES	LOG OF BORING B-2				
	W.	ASSOCIATES					(Page 1 of 1)
	601 Eas	Bowen & Friedel, Inc. It Main Street, Suite 100 Hill, Maryland 21804	Logged By:	: March 2, 202 : E. Cross : B. Wallers	2		
	E	Byrd Park Project ot No.: JDH-10/22/122	Drilling Method:	: Hand Auger : 5 feet			
Depth in Feet	Surf. Elev. 1.73	DESCRIPT	ION	GRAPHIC	uscs	Sample	REMARKS
	- 1.73 73	Brown to gray, wet, fine to med little silt (fill)	ium SAND, with		SM	1	Scale 1" ~ 2.25 feet Approximately 12 inches of organic bearing soil was encountered at the ground surface.
2	,27	Gray, wet, fine to medium SAN			SP		Groundwaler was encountered at 2 feet
-		Black, wet to saturated, fine to i little sill (trash, plastic, wood: fill	medium SAND, with)		SM	2	during augering operations.
3-	1.27	Dark brown, saturated, Peat (w	ood debris)			3	
4-	2.27				РТ		
5-	3.27	Boring terminated at 5 feet.			:	4	
6-	4.27	boling terminated at 0 leet.					
7-	5.27						
8-	6.27						
9-	7.27						
10-	8.27						
11-	9.27						
12-	10.27						
13-	11.27						
14	12,27						
15-				<u>.</u> .			

	ŧЮ	ES HYNES & Associates		LC	IG OF	BORIN	NG B-3 (Page 1 of 1)
	601 Eas Snow	, Bowen & Friedel, Inc. st Main Street, Suite 100 v Hill, Maryland 21804 Byrd Park Project ct No.: JDH-10/22/122	Date Completed; Logged By: Drilled By: Drilling Method: Total Depth:	: March 2, 202 : E. Cross : B. Wallers : HSA (Geopre : 10 feel		Г) (DP)	
Depth in Feet	Surf. Elev. 1,73	DESCRIPT	ION	GRAPHIC	nscs	Sample	REMARKS
0-	- 1.73	Brown to gray, wet to saturated	I, fine to medium			1	Scale 1" ~ 2.25 feet
2-	73	SAND, with some silt, trace cla	у		SM	2	Approximately 6 inches of organic bearing soll was encountered at the ground surface. Groundwater was encountered at 3 feet during drilling operations. At completion, water was at 2.1 feet.
-	1.27	Brown to gray, saturated, fine t with some slit, trace clay	o medium SAND,		SM	3	Laboratory Test Results Sample No. 3
5 - 5 - 5 - 6 - 7 - 7 - 7	2.27 3.27 4.27 5.27 6.27	Gray, saturated, fine to mediun silt	n SAND, with trace		SP	4	From 3 to 4 feet Sleve Analysis Sieve Passing Size % No. 4 100 No. 10 99.8 No. 20 96.0 No. 40 80.4 No. 60 54.6 No. 100 33.6 No. 200 26.2
- 9-	7.27	Dark brown, saturated, Peat			PT	5	Natural Moisture = 11.3%
- 10	8.27	Boring terminated at 10 feet.					
11-	9.27						
12	10.27						
13-	11.27						
14- -	12.27						
15-		L					

	HYN	ES HYNES & Associates		LO	G OF	BORIN	NG B-4 (Page 1 of 1)
	601 Eas Snow	Bowen & Friedel, Inc. st Main Street, Suite 100 / Hill, Maryland 21804 Byrd Park Project ct No.: JDH-10/22/122	Date Completed: Logged By: Drilled By: Drilling Method: Total Depth:	: March 2, 202 : E. Cross : B. Wallers : HSA (Geopro : 10 feel		') (OP)	
Depth in Feet	Surf. Elev. 0	DESCRIPT	'ION	GRAPHIC	nscs	Sample	REMARKS
-	- 0 1	Brown to gray, saturated, fine t with little to some silt, trace to l organics	io medium SAND, Ittle clay, trace			1	Scale 1" ~ 2.25 feel Approximately 6 Inches of organic bearing soil was encountered at the ground surface.
-					SM	2	Groundwater was encountered at 4 feet during drilling operations. At completion, water was at 1.4 feet. Laboratory Test Results
-	-4	Gray, saturated, fine to mediur silt, trace clay	n SAND, with Irace			3	Sample No. From lo feet Sieve Analysis
	-6				SP		Sleve Passing Size % 3/4" 100 1/2" 98.1 2/0" 57.2
-	-7					4	3/8" 97.8 No. 4 84.0 No. 10 90.3 No. 20 85.0 No. 40 67.7 No. 60 37.3 No. 100 12.3
9-	9	Dark brown, saturated, Peat			PT	5	No. 200 6,4 Natural Moisture = 45.9%
-	-10 -11	Boring terminated at 10 feet.					uJ
-	-12						
-	-13						
15							

	HYN	ES HYNES	LOG OF BORING B-5				IG B-5
	₩.	ASSOCIATES					(Page 1 of 1)
	601 Eas Snow	, Bowen & Friedel, Inc. st Main Street, Suite 100 / Hill, Maryland 21804 Byrd Park Project ct No.: JDH-10/22/122	Date Completed; Logged By; Drifted By; Drifting Method; Total Depth;	: March 2, 202 : E. Cross : B. Walters : Hand Auger : 6 feet	22		
Depth in Feet	Surf. Elev. 2.17	DESCRIPT	ION	GRAPHIC	uscs	Sample	REMARKS
-	- 2.17 - 1.17	Dark brown, wet, organic SILT, medium sand (trace wood deb	, with some fine to ris)		oL	ŋ	Scale 1" ~ 2.25 feet Approximately 36 inches of organic slit was encountered at the ground surface. Groundwater was encountered at 4.5
2-	17					2	feet during augering operations.
3-	83	Gray, wet, fine to coarse SANE trace gravel), with little silt,		SM	3	
4-	1.83	Gray to brown, wet to saturated SAND, with some silt, trace cla	d, fine to medium y (trace wood		SM	4	
5-	2.83	debris) Dark brown, saturated, Peat Dark gray, saturated, fine to mi	edium SAND and		PT SM-ML	5	
6-	3.83	clayey, trace organic sitt Boring terminated at 6 feet.					[
7	4.83						
8-	5.83						
9-	6.83						
10-	7.83						
11-	8.83						
12-	9.83						
13-	10.83						
i4-	11.83						
15-							

	HYNI	S HYNES		LC	G OF	BORIN	NG B-6
	*	ASSOCIATES					(Page 1 of 1)
	601 Eas Snow E	Bowen & Friedel, Inc. st Main Street, Suite 100 / Hill, Maryland 21804 Byrd Park Project st No.: JDH-10/22/122	Date Completed: Logged By: Drilled By: Drilling Method: Total Depth:	: March 2, 202 : E. Cross : B. Walters : Hand Auger : 6 feet		·	
Depth in Feet	Surf. Elev. 2.21	DESCRIPT	10N	GRAPHIC	SOSU	Sample	REMARKS
- 1	- 2.21 - 1.21 21	Brown, wet, fine to coarse SAN little silt, trace gravel (fill)	D, with trace to		SP-SM	1	Scale 1" ~ 2.25 feet Approximately 6 inches of organic bearing soil was encountered at the ground surface. Groundwater was encountered at 4 feet
-		Brown, wet, fine to coarse SAN little silt (fill)	D, with trace to		SP-SM	2	during augering operations.
-	79	Dark brown, saturated, fine to c little silt, trace organic slit, trace	coarse SAND, with e gravel (trash fill)			3	
-	1.79				SM	4	
-	2.79					5	
6-	3.79	Boring terminated at 6 feet.		<u>- 10100 00100 00100 0</u>			l
7-	4.79						
8-	5.79						
9-	8.79						
10-	7.79						
11-	8.79						
12-	9.79						
13-	10.79						
14-	11.79						
- 15-							

HYNES HYNES & ASSOCIATES			LOG OF BORING B-7 (Page 1 of 1)						
Davis, Bowen & Friedel, Inc. 601 East Main Street, Suite 100 Snow Hill, Maryland 21804 Byrd Park Project Project No.: JDH-10/22/122			Date Completed: Logged By: Drilled By: Drilling Method: Total Depth:	: March 2, 202 : E. Cross : B. Walters : Hand Auger : 4 feet	22				
Depth in Feet	Surf. Elev. 2.21	DESCRIPT	GRAPHIC	SOSN	Sample	REMARKS			
- 1- -	- 2.21 - 1.21 21	Dark brown to black, wet, fine t with trace to little silt (crushed a		SP-SM	1	Scale 1" ~ 2.25 feet Approximately 12 inches of organic bearing soil was encountered at the ground surface. Groundwater was encountered at 2.5			
-	79	Dark brown to black, wet, organ fine to medium sand, little silt (t	nic SILT, with some trash)		OL	2	feet during augering operations.		
	1.79 2.79 3.79 4.79 5.79 5.79 5.79 5.79 8.79 8.79 8.79 9.79 10.79 11.79	Boring terminated at 4 feet.				<u>1</u>			
15-									

HYNES HYNES & ASSOCIATES			LOG OF BORING B-8 (Page 1 of 1)					
Davis, Bowen & Friedel, Inc. 601 East Main Street, Suite 100 Snow Hill, Maryland 21804 Byrd Park Project Project No.: JDH-10/22/122			Date Completed: Logged By: Drifted By: Drifting Method: Total Depth:	: March 2, 20. : E. Cross : B. Wallers : HSA (Geop) : 10 feet		7) (DP)		
Depth in Feet	Surf. Elev. 2,49	DESCRIPT	ION	GRAPHIC	nscs	Sample	REMARKS	
-	- 2.49 - 1.49	Brown to gray, wet to saturated SAND, with little silt (fill)	, fine to medium		SM	1	Scale 1" ~ 2,25 feet Approximately 12 inches of organic bearing soil was encountered at the ground surface. Groundwater was encountered at 4 feet during augering operations. At completion, water was at 3.15 feet.	
2-	49 51					2		
-	-1.51	Dark gray to dark brown, satura SAND and clayey SILT, with tra wood debris: fill)		SM-ML	3			
-	2.51	Dark brown to black, saturated, debris (construction debris: fill)	PEAT, with wood		PT	4		
	3.51 4.51 5.51	Brown, saturated, Peat			РТ	5		
-	6.51 7.51					6		
11- - 12- - 13-	8.51 9.51 10.51 11.51	Boring terminated at 10 feet.						

	нүл	ES HYNES & ASSOCIATES		LC)G OF	BORIN	LOG OF BORING B-9 (Page 1 of 1)							
	601 Eas Snow	, Bowen & Friedel, Inc. st Main Street, Suite 100 v Hill, Maryland 21804 Byrd Park Project ct No.: JDH-10/22/122	Date Completed: Logged By: Drilled By: Drilling Method: Total Depth:	: March 2, 202 : E. Cross : 8. Walters : Hand Auger : 6 feet	22									
Depth in Feet	Surf. Elev. 4.29	DESCRIPT	ION	GRAPHIC	sosn	Sample	REMARKS							
 1	- 4.29 - 3.29	Brown to gray, wet, fine to med trace to little silt, trace gravel	ium SAND, with		SP-SM	1	Scale 1" ~ 2.25 feet Approximately 6 inches of organic bearing soil was encountered at the ground surface. Groundwater was encountered at 4 feet							
_	- 2.29	Brown to gray, wet, fine to med trace to little silt	ium SAND, with		SP-SM	2	during augering operations.							
-	- 1.29	Brown to gray, wet to saturated SAND, with trace to little silt	, fine to medium			3								
-	29				SP-SM	4								
5-	71					5								
6-	1.71	Boring lerminated at 6 feet.		K CAS GINAGAN										
7-	2.7 1													
8-	3.71													
9	4.71													
10-	5.71													
11-	6.71													
12-	7.71													
13-	8.71													
14-	9.71													
- 15-														

	HYNI	ES HYNES & Associates		LO	g of e	BORIN	G B-10 (Page 1 of 1)		
	601 Eas Snow	, Bowen & Friedel, Inc. st Main Street, Suite 100 r Hill, Maryland 21804 Byrd Park Project ct No.: JDH-10/22/122	Logged By: Drilled By: Drilling Method:	iompleted: : March 2, 2022 d By: : E. Cross By: : B. Walters Method: : HSA (Geoprobe 7822 DT) (DP)					
Depth in Feet	Surf. Elev. 2.59	DESCRIPT	ION	GRAPHIC	nscs	Sample	REMARKS		
-	- 2.59 - 1.59	Brown to gray, wet to saturated SAND, with trace silt, trace clay	l, fine to coarse /, trace gravel (fill)			1	Scale 1" - 2.25 feet Approximately 10 Inches of organic		
2-	59 41				SP-SM	2	bearing soit was encountered at the ground surface. Groundwater was encountered at 2 feet during augering operations. At completion, water was at 1.45 feet. Laboratory Test Results		
4-	1.41	Gray, saturated, fine to medium to little silt, trace gravel (fill) Gray, saturated, fine to medium	n SAND, with little to		SP-SM	3	Sample No. 2 From 1 to 3.5 feet		
-	2.41 3.41	some silt, trace gravel (trace de fill) Brown, saturated, Peat	2011s, giass, wood.				Sieve Analysis Sieve Passing Size % 3/4" 100 1/2" 92.6 3/8" 92.6		
-	4.41 5.41				РТ	5	376 92.6 No. 4 91.0 No. 10 89.6 No. 20 82.8 No. 40 64.0 No. 60 38.0 No. 100 17.3 No. 200 10.6		
-	6.41						Natural Moisture = 15.8%		
-	8.41	Boring terminated at 10 feet.							
12-	9.41								
-	10.41								
14- 	11.41			,					

HYN	ES HYNES & Associates		LO	g of i	BORIN	IG B-11 (Page 1 of 1)
601 Eas Snow	st Main Street, Suite 100 7 Hill, Maryland 21804 Byrd Park Project	Date Completed: Logged By: Drilled By: Drilling Method: Total Depth:	: E. Cross : B. Walters			
Surf. Elev. 1.81	DESCRIPT		GRAPHIC	rscs	Sample	REMARKS
- 1.81 81	Brown, saturated, fine to medi with trace clay, trace gravel (fil	um SAND and SILT, II)		SM-ML	1	Scale 1" ~ 2.25 feet Approximately 12 inches of organic bearing soil was encountered at the ground surface.
19	Brown to gray, saturated, fine t with little to some silt, trace cla organic silt (fill)	to medium SAND, y, trace gray, trace	SM	SM	2	ground surface. Groundwater was encountered at 1.5 feet during drilling operations. At completion, water was at 1.1 feet.
1.19 2.19	Brown to gray, saturated, fine t with some sill, trace clay, trace silt, (glass debris: fill)	to medium SAND, gray, trace organic		SM	3	
3.19 4.19	Brown, saturated, Peat					
5.19 6.19				ΡT	4	
7.19						
8.19 9.19	Boring terminated at 10 feet.		<u> </u>		··	······································
10.19 11.19						
12.19						
	Davis, 601 Eas Snow Proje Surf. Elev. 1.81 - 1.81 19 2.19 2.19 2.19 3.19 3.19 4.19 5.19 6.19 7.19 8.19 9.19 10.19 11.19	& ASSOCIATES Davis, Bowen & Friedel, Inc. 601 East Main Street, Suite 100 Snow Hill, Maryland 21804 Byrd Park Project Project No.: JDH-10/22/122 Surf. Elev. DESCRIPT 1.81 Brown, saturated, fine to mediwith trace clay, trace gravel (fine with trace clay, trace gravel (fine with trace clay, trace gravel (fine with some silt, trace clay organic silt (fill) 19 Brown to gray, saturated, fine with some silt, trace clay, trace silt, (glass debris: fill) 119 Brown, saturated, Peat 4.19 Brown, saturated, Peat 4.19 Brown, saturated, Peat 4.19 Brown saturated at 10 feet. 7.19 Boring terminated at 10 feet. 9.19 Boring terminated at 10 feet.	& ASSOCIATES Davis, Bowen & Friedel, Inc. 601 East Main Street, Suile 100 Snow Hill, Maryland 21804 Date Completed: Logged By: Drilled By: Driled By: Drilled By: Drilled By: Drilled By: Dril	& LO Davis, Bowen & Friedel, Inc. 601 East Main Street, Suite 100 Snow Hill, Maryland 21804 Date Completed: Logged By: Snow Hill, Maryland 21804 March 2, 20: E. Cross Brid Park Project Dnilling Method: 18, 18, (Geopr Project No: JDH-10/22/122 Date Completed: Dnilling Method: 18, 18, (Geopr Total Depth: 19, 18, 18, 18, 19, 19, 19, 19, 19, 19, 19, 19, 19, 19	ASSOCIATES LOG OF R Davis, Bowen & Friedal, Inc. 601 East Main Street, Suile 100 Snow Hill, Maryland 21804 Date Completed: Loggel 97: Builde 97: Delited 97: Total Deptr: : March 2, 2022 E. Cross B. Wilters Byrd Park Project Drilling Method: Delited 97: Total Deptr: : March 2, 2022 E. Cross B. Wilters Surf. Elev: 1.81 DESCRIPTION : E. Cross B. Wilters Surf. Elev: 1.81 DESCRIPTION : Staturated, fine to medium SAND and SILT, with trace clay, trace gravel (fill) -1.81 Brown to gray, saturated, fine to medium SAND, organic sill (fill) SM-ML -1.9 With frace clay, trace gray, trace organic sill, (glass debris: fill) SM -1.19 Brown, saturated, Peat SM -1.19 Brown to gray, saturated, fine to medium SAND, with some sill, trace clay, trace organic sill (fill) SM -3.19 Brown to gray, saturated, fine to medium SAND, sill, (glass debris: fill) SM -4.19 Brown, saturated, Peat Image: saturated, Peat -4.19 Boring terminated at 10 feet.	& LOG OF BORIN Davis, Bowen & Friedal, Inc. Date Completed: : March 2, 2022 Byrd Park Project Dorled By: :: B. Walters Byrd Park Project Drilling Method: :: H3A (Seeprote 7822 DT) (DP) Frider No:: JDH-10/22/122 Total Depth: :: 10 test Surf. DESCRIPTION Drilling Method: :: H3A (Seeprote 7822 DT) (DP) Total Depth: :: 10 test :: 10 test :: 10 test Surf. DESCRIPTION Drilling Method: :: 10 test Surf. DESCRIPTION Drilling Method: :: 10 test 1::11 Brown, saturated, fine to medium SAND and SILT, with trace clay, trace gravel (fill) :: 10 test :: 10 test 1::31 Brown to gray, saturated, fine to medium SAND, with trace clay, trace organic sit (fill) :: 10 test :: 10 test -:.19 Brown to gray, saturated, fine to medium SAND, with trace clay, trace organic sit (glass debris: fill) :: 10 test :: 10 test -:.19 Brown saturated, Peat :: 10 test :: 10 test :: 10 test -:.19 Boring terminated at 10 feet. :: 10 test : 11 test -:.19 :: 10 test :: 10 test

	HYNI	ES HYNES		LO	g of e	BORIN	G B-12	
	₩¢	ASSOCIATES					(Page 1 of 1)	
· · · · · · · · · · · · · · · · · · ·	601 Eas Snow	, Bowen & Friedel, Inc. st Main Street, Suite 100 / Hill, Maryland 21804 Byrd Park Project ct No.: JDH-10/22/122	Date Completed: Logged By: Drilled By: Drilling Method: Total Depth:	: March 2, 202 : E. Cross : B. Wallers : Hand Auger : 6 feel	22			
Depth in Feet	Surf. Elev. 2.37	DESCRIPT	ION	GRAPHIC	nscs	Sample	REMARKS	
1-	- 2.37 - 1.37	Brown to gray, wet, fine to coar trace to little silt, trace gravel	se SAND, with		SP-SM	1	Scale 1" ~ 2.25 feet Approximately 6 inches of organic bearing soil was encountered at the ground surface.	
-	37	Dark gray, wet, clayey SILT, wit to medium sand	th little to some fine		ML	2	Groundwater was encountered at 3 feet during augering operations.	
3-	63	Gray, wet, fine to medium SAN	D, with trace silt		SP	3		
4-	1. 6 3	Brown, saturated, Peat	·			4		
5-	2.63				РT			
6-	3.63	Boring terminated at 6 feet.				5		
7-	4.83							
8-	5.63							
9-	6.63							
10-	7.63							
11-	8.63							
12-	9.63							
13	10.63 .							
14-	11.63							
15-								

Laboratory Data – Groundwater Byrd Park Project Project No. JDH 10/22/122

Analyte	B -1	B-3	B-4	B-8	B -10	B-11	MDE Standard (ug/L)
Acenaphthene	ND	ND	0.53	ND	ND	ND	53
Benzo(a) anthracene	ND	ND	1.4	ND	ND	ND	0.03
Benzo(a) pyrenc	ND	ND	2.5	ND	ND	ND	0.2
Benzo(b) fluoranthene	ND	ND	1.9	ND	ND	ND	0.25
Benzo(k) fluoranthene	ND	ND	2.1	ND	ND	ND	2,5
Benzo(g,h,i) perylene	ND	ND	1.4	ND	ND	ND	NA
Chrysene	ND	ND	1.5	ND	ND	ND	25
Dibenz(a,h) Anthracene	ND	ND	0.51	ND	ND	ND	0.025
Diethyl Phthalate	ND	ND	ND	1.5	ND	ND	90
Fluoranthene	ND	ND	2.0	ND	ND	ND	80
Indeno(1,2,3-c,d) Pyrene	ND	ND	1.6	ND	ND	ND	0.25
Phenanthrene	ND	ND	0.29	ND	ND	ND	12
Pyrene	ND _	ND	2.3	ND	ND	ND	12

Test Results Reported in micrograms per liter (ug/L) ND = Not Detected

NA = Not Available (no standard listed) *Results reported via method SW-846 8270

Pa. Sec. et al la

Project Name: Byrd Park PSS Project No.: 22030402

March 11, 2022

Rich Rhoads John D. Hynes & Associates 32185 Beaver Run Drive Salisbury, MD 21801

Reference: PSS Project No: 22030402 Project Name: Byrd Park Project Location: Snow Hill, MD Project ID.: 10-22-122

Dear Rich Rhoads:

This report includes the analytical results from the analyses performed on the samples received under the project name referenced above and identified with the Phase Separation Science (PSS) Project number(s) **22030402**.

All work reported herein has been performed in accordance with current NELAP standards, referenced methodologies, PSS Standard Operating Procedures and the PSS Quality Assurance Manual unless otherwise noted in the Case Narrative Summary. PSS is limited in liability to the actual cost of the sample analysis done.

PSS reserves the right to return any unused samples, extracts or related solutions. Otherwise, the samples are scheduled for disposal, without any further notice, on April 8, 2022, with the exception of air canisters which are cleaned immediately following analysis. This includes any samples that were received with a request to be held but lacked a specific hold period. It is your responsibility to provide a written request defining a specific disposal date if additional storage is required. Upon receipt, the request will be acknowledged by PSS, thus extending the storage period.

This report shall not be reproduced except in full, without the written approval of an authorized PSS representative. A copy of this report will be retained by PSS for at least 5 years, after which time it will be disposed of without further notice, unless prior arrangements have been made.

We thank you for selecting Phase Separation Science, Inc. to serve your analytical needs. If you have any questions concerning this report, do not hesitate to contact us at 410-747-8770 or info@phaseonline.com.

Sincerely.

CAL A J

Cathy Thompson QA Officer



Version 1.000

Certificate of Analysis



Project Name: Byrd Park

PSS Project No.: 22030402

Project ID: 10-22-122

The following samples were received under chain of custody by Phase Separation Science (PSS) on 03/04/2022 at 13:00 am-

PSS Sample ID	Sample ID	Matrix	Date/Time Collected
22030402-001	8-1	GROUND WATER	03/02/22 16:00
22030402-002	B-3	GROUND WATER	03/02/22 16:00
22030402-003	B-4	GROUND WATER	03/02/22 16:00
22030402-004	B-8	GROUND WATER	03/02/22 16:00
22030402-005	B-10	GROUND WATER	03/02/22 16:00
22030402-006	13-11	GROUND WATER	03/02/22 16:00

Please reference the Chain of Custody and Sample Receipt Checklist for specific container counts and preservatives. Any sample conditions not in compliance with sample acceptance criteria are described in Case Narrative Summary.

Notes:

- E. The presence of a common laboratory contaminant such as methylene chloride may be considered a possible laboratory artifact. Where observed, appropriate consideration of data should be taken.
- 2. Unless otherwise noted in the case narrative, results are reported on a dry weight basis with the exception of pH. flashpoint, moisture, and paint filter test.
- 3. Drinking water samples collected for the purpose of compliance with SDWA may not be suitable for their intended use unless collected by a certified sampler [COMAR 26.08.05.07.C.2].
- 4. The analyses of 1,2-dibromo-3-chloropropane (DBCP) and 1,2-dibromoethane (EDB) by EPA 524.2 and calcium, magnesium, sodium and iron by EPA 200.8 are not currently promulgated for use in testing to meet the Safe Drinking Water Act and as such cannot be used for compliance purposes. The listings of the current promulgated methods for testing in compliance with the Safe Drinking Water Act am be found in the 40 CFR part 141.1, for the primary drinking water contaminates, and part 141.3, for the secondary drinking water contaminates.
- Sample prepared under EPA 3550C with concentrations greater than 20 mg/Kg should employ the microtip extraction procedure if required to meet data quality objectives.
- 6. The analysis of acrolein by EPA 624 must be analyzed within three days of sampling anless pH is adjusted to 4-5 units [40 CFR part 136.3(e)].
- 7. Method 180.1, The Determination of Turbidity by Nephelometry, recommends samples over 40 NTU be diluted until the turbidity falls below 40 units. Routine samples over 40 NTU may not be diluted as long as the data quality objectives are not affected.
- 8. Alkalinity results analyzed by EPA 310.2 that are reported by dilution are estimated and are not in compliance with method requirements.

Standard Flags/Abbreviations:

- B A target analyte or common laboratory contaminant was identified in the method blank. Its presence indicates possible field or laboratory contamination.
- C Results Pending Final Confirmation.
- E The data exceeds the upper calibration limit: therefore, the concentration is reported as estimated.
- Fail The result exceeds the regulatory level for Toxicity Characteristic (TCLP) as cited in 40 CFR 261.24 Table 1.
- J The target analyte was positively identified below the reporting limit but greater than the MDL.
- MDL This is the Laboratory Method Detection Limit which is equivalent to the Limit of Detection (LOD). The LOD is an estimate of the minimum amount of a substance that an analytical process can reliably detect. This value will remain constant across multiple similar instrumentation and among different analysts. An LOD is analyte and matrix specific.
- ND Not Detected at or above the reporting limit.
- RL PSS Reporting Limit.
- U Not detected.

Certifications:

NELAP Certifications: PA 68-03330, VA 460156 State Certifications: MD 179, WV 303 Regulated Soil Permit: P330-12-00268 NSWC USCG Accepted Laboratory EDISE MWAA LD1997-0041-2015

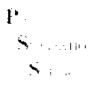
Explanation of Qualifiers



Project Name: Byrd Park PSS Project No.: 22030402

Sample ID: B-1 Date/Time Sampled: 03/02/2022 16:00 PSS Sample ID: 22030402-001 Matrix: GROUND WATER Date/Time Received: 03/04/2022 11:00 TCL Semivolatile Organic Compounds Analytical Method: SW-846 8270 E Preparation Method: SW3510C Qualifier(s): See Batch 192086 on Case Narrative Rt Flag Dif Prepared Analyzed Analyzed

	Result	Units	RL	Flag Dil	Prepared	Analyzed	Analyst
Acenaphthene	ND	ug/L	0.25	1	03/07/22	03/07/22 13:56	1070
Acenaphthylene	ND	ug/L	0.25	1	03/07/22	03/07/22 13:56	1070
Acetophenone	ND	ug/L	1.0	1	03/07/22	03/07/22 13:56	1070
Anthracene	ND	ug/L	0.25	1	03/07/22	03/07/22 13:56	1070
Atrazine	ND	ug/l.	2.0	1	03/07/22	03/07/22 13:56	1070
Benzo(a)anihracene	ND	ug/l.	0.25	1	03/07/22	03/07/22 13:56	1070
Benzo(a)pyrene	ND	ug/L	0.25	1	03/07/22	03/07/22 13:56	1070
Benzo(b)/luoranthene	ND	ug/L	0.25	1	03/07/22	03/07/22 13:56	1070
Benzo(g,h,i)perylene	ND	ug/L	0.25	1	03/07/22	03/07/22 13:56	1070
Benzo(k)fluoranthene	ND	ug/L	0.25	1	03/07/22	03/07/22 13:56	1070
Biphenyl (Diphenyl)	ND	ug/L	1.0	1	03/07/22	03/07/22 13:56	1070
Butyl benzyl phthalate	ND	ug/L	1.0	1	03/07/22	03/07/22 13:56	1070
bis(2-chloroethoxy) methane	ND	ug/L	1.0	1	03/07/22	03/07/22 13:56	1070
bis(2-chloroethyl) ether	ND	ug/L	1.0	1	03/07/22	03/07/22 13:56	1070
bis(2-chloroisopropyl) ether	ND	ug/L	1.0	1	03/07/22	03/07/22 13:56	1070
bis(2-ethylhexyl) phthalate	ND	ug/L	1.0	1	03/07/22	03/07/22 13:56	1070
4-Bromophenylphenyl ether	ND	ug/L	1.0	1	03/07/22	03/07/22 13:56	1070
Di-n-butyl phthalale	ND	ug/l.	1.0	1	03/07/22	03/07/22 13:56	1070
Carbazole	ND	ug/L	1.0	1	03/07/22	03/07/22 13:56	1070
Caprolactam	ND	սց/Է	2.0	1	03/07/22	03/07/22 13:56	1070
4-Chloro-3-methyl phenol	ND	ug/L	1.0	1	03/07/22	03/07/22 13:56	1070
4-Chloroaniline	ND	ug/L	1.0	1	03/07/22	03/07/22 13:56	1070
2-Chloronaphlhalene	ND	ug/L	1.0	1	03/07/22	03/07/22 13:56	1070
2-Chlorophenol	ND	ug/L	1.0	1	03/07/ 2 2	03/07/22 13:56	1070
4-Chlorophenyl Phenyl ether	ND	ug/L	1.0	1	03/07/22	03/07/22 13:56	1070
Chrysene	ND	ug/L	0.25	1	03/07/ 2 2	03/07/22 13:56	1070
Dibenz(a,h)Anthracene	ND	ug/L	0.25	1	03/07/22	03/07/22 13:56	1070
Dibenzofuran	ND	ug/L	1.0	1	03/07/22	03/07/22 13:56	1070
3,3-Dichlorobenzidine	NĎ	ug/L	1.0	1	03/07/22	03/07/22 13:56	1070
2,4-Dichlorophenol	ND	ug/L	1.0	1	03/07/22	03/07/22 13:56	1070
Diethyl phthalate	ND	ug/L	1.0	1	03/07/22	03/07/22 13:56	1070
Dimethyl phthalate	ND	ug/L	1.0	1	03/07/22	03/07/22 13:56	1070
2,4-Dimethylphenol	ND	ug/L	1.0	1	03/07/22	03/07/22 13:56	1070
4,6-Dinitro-2-methyl phenol	ND	ug/L	5.0	1	03/07/22	03/07/22 13:56	1070
2,4-Dinitrophenol	ND	ug/L	5.0	1	03/07/22	03/07/22 13:56	1070

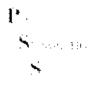


Project Name: Byrd Park PSS Project No.: 22030402

Sample ID: B-1Date/Time Sampled: 03/02/2022 16:00PSS Sample ID: 22030402-001Matrix: GROUND WATERDate/Time Received: 03/04/2022 11:00TCL Semivolatile Organic CompoundsAnalytical Method: SW-846 8270 EPreparation Method: SW3510C

Qualifier(s). See Batch 192086 on Case Narrative.

	Result	Units	RL	Flag Dil	Prepared	Analyzed	Analyst
2,4-Dinitrotoluenc	ND	ug/L	2.0		03/07/22	03/07/22 13:56	1070
2,6-Dinitrotoluene	ND	ug/L	2.0		03/07/22	03/07/22 13:56	1070
Fluoranthene	ND	ug/L	0.25		03/07/22	03/07/22 13:56	1070
Fluorene	ND	ug/L	0.25		03/07/22	03/07/22 13:56	1070
Hexachlorobenzene	ND	ug/L	1.0		03/07/22	03/07/22 13:56	1070
Hexachlorobutadiene	ND	ug/L	1.0		03/07/22	03/07/22 13:56	1070
Hexachlorocyclopentadiene	ND	ug/L	2.0		03/07/22	03/07/22 13:56	1 0 70
Hexachloroelhane	ND	ug/L	1.0		03/07/22	03/07/22 13:56	1070
Indeno(1,2,3-c,d)Pyrene	ND	ug/L	0.25		03/07/22	03/07/22 13:56	1070
Isophorone	ND	ug/L	1.0		03/07/22	03/07/22 13:56	1070
2-Methylnaphthalene	ND	ug/L	0.25		03/07/22	03/07/22 13:56	1070
2-Methyl phenol	ND	ug/L	1.0		03/07/22	03/07/22 13:56	1070
3&4-Methylphenol	ND	ug/L	1.0		03/07/22	03/07/22 13:56	1070
Naphthalene	ND	ug/L	0.25		03/07/22	03/07/22 13:56	1070
2-Nitroaniline	ND	ug/L	2.0		03/07/22	03/07/22 13:56	1070
3-Nitroaniline	ND	ug/L	2.0		03/07/22	03/07/22 13:56	1070
4-Nitroaniline	ND	ug/L	2.0		03/07/22	03/07/22 13:56	1070
Nitrobenzene	ND	ug/L	1.0		03/07/22	03/07/22 13:56	1070
2-Nitrophenol	ND	ug/L	1.0		03/07/22	03/07/22 13:56	1070
4-Nitrophenol	ND	ug/L	5.0		03/07/22	03/07/22 13:56	1070
N-Nitrosodi-n-propyl amine	ND	µg/L	1.0		03/07/22	03/07/22 13:56	1070
N-Nitrosodiphenylamine	ND	ug/L	1.0		03/07/22	03/07/22 13:56	1070
Di-n-octyl phihalate	ND	µg/L	2.0		03/07/22	03/07/22 13:56	1070
Pentachlorophenol	ND	ug/L	2.0		03/07/22	03/07/22 13:56	1070
Phenanthrene	ND	ug/L	0.25		03/07/22	03/07/22 13:56	1070
Phenol	ND	ug/L	1.0		03/07/22	03/07/22 13:56	1070
Pyrene	ND	ug/L	0.25		03/07/22	03/07/22 13:56	1070
Pyridine	ND	ug/L	1.0		F 03/07/22	03/07/22 13:56	1070
2,4.5-Trichlorophenol	ND	ug/L	1.0		03/07/22	03/07/22 13:56	1070
2,4.6-Trichlorophenol	ND	ug/L	1.0		03/07/22	03/07/22 13:56	1070



Project Name: Byid Park PSS Project No.: 22030402

Sample ID: B-1	D	Date/Time Sampled:		03/02/2022 16:0	0 PSS Sample	PSS Sample ID: 22030402-001					
Matrix: GROUND WATER	D	ate/Tin	ne Received:	03/04/2022 11:0	0						
TCL Semivolatile Organic Compounds	Analytical	Method	: SW-846 8270	E	Preparation Method: SW3510C						
Qualifier(s): See Batch 192086 on Case Narrative.											
Surrogate(s)	Recovery		Limits								
2-Fluorobiphenyl	83	%	53-103	1	03/07/22	03/07/22 13:56	1070				
2-Eluorophenol	68	%	56-104	1	03/07/22	03/07/22 13:56	1070				
Nitrobenzene-d5	74	%	44-103	1	03/07/22	03/07/22 13:56	1070				
Phenol-d6	78	%	47-108	t	03/07/22	03/07/22 13:56	1070				
Terphenyl-D14	102	%	69-111	1	03/07/22	03/07/22 13:56	1070				
2,4.6 Tribromophenol	88	%	42-118	1	03/07/22	03/07/22 13:56	1070				



Project Name: Byrd Park PSS Project No.: 22030402

Sample ID: B-3Date/Time Sampled: 03/02/2022 16:00PSS Sample ID: 22030402-002Matrix: GROUND WATERDate/Time Received: 03/04/2022 11:00TCL Semivolatile Organic CompoundsAnalytical Method: SW-846 8270 EPreparation Method: SW3510C

Qualifier(s): See Batch 192086 on Case Narrative.

	Result	Units	RL	Flag Dil	Prepared	Analyzed	Analyst
Acenaphthene	ND	ug/L	0.25	1	03/07/22	03/07/22 14:24	1070
Acenaphthylene	ND	ug/L	0.25	1	03/07/22	03/07/22 14:24	1070
Acelophenone	ND	ug/L	1.0	1	03/07/22	03/07/22 14:24	1070
Anthracene	ND	ug/L	0.25	1	03/07/22	03/07/22 14:24	1070
Atrazine	ND	ug/L	2.0	1	03/07/22	03/07/22 14:24	1070
Benzo(a)anthracene	ND	ug/E	0.25	1	03/07/22	03/07/22 14:24	1070
Benzo(a)pyrene	ND	ug/L	0.25	1	03/07/22	03/07/22 14:24	1070
Benzo(b)fluoranthene	ND	ug/L	0.25	1	03/07/22	03/07/22 14:24	1070
Benzo(g,h,i)perylene	ND	ug/L	0.25	1	03/07/22	03/07/22 14:24	1070
Benzo(k)fluoranthene	ND	ug/L	0.25	1	03/07/22	03/07/22 14:24	1070
Biphenyl (Diphenyl)	ND	ug/L	1.0	1	03/07/22	03/07/22 14:24	1070
Butyl benzyl phlhalate	ND	ug/L	1.0	1	03/07/22	03/07/22 14:24	1070
bis(2-chloroethoxy) methane	ND	ug/L	1.0	1	03/07/22	03/07/22 14:24	1070
bis(2-chloroethyl) ether	ND	ug/L	1.0	1	03/07/22	03/07/22 14:24	1070
bis(2-chloroisopropyf) ether	ND	ug/L	1.0	1	03/07/22	03/07/22 14:24	1070
bis(2-ethylhexyl) phthalate	ND	ug/L	1.0	1	03/07/22	03/07/22 14:24	1070
4-Bromophenylphenyl ether	ND	ug/L	1.0	1	03/07/22	03/07/22 14:24	1070
Di-n-butyl phthalale	ND	ug/L	1.0	1	03/07/22	03/07/22 14:24	1070
Carbazole	ND	սց/Լ	1.0	1	03/07/22	03/07/22 14:24	1070
Caprolactam	ND	սց/Լ	2.0	1	03/07/22	03/07/22 14:24	1070
4-Chloro-3-methyl phenol	ND	ug/L	1.0	1	03/07/22	03/07/22 14:24	1070
4-Chloroaniline	ND	ug/L	1.0	1	03/07/22	03/07/22 14:24	1070
2-Chloronaphthalene	ND	ug/L	1.0	1	03/07/22	03/07/22 14:24	1070
2-Chlorophenol	ND	ug/L	1.0	1	03/07/22	03/07/22 14:24	1070
4-Chlorophenyl Phenyl ether	ND	ug/L	1.0	1	03/07/22	03/07/22 14:24	1070
Chrysene	ND	ug/L	0.25	1	03/07/22	03/07/22 14:24	1070
Dibenz(a,h)Anthracene	ND	ug/L	0.25	1	03/07/22	03/07/22 14:24	1070
Dibenzofuran	ND	ug/L	1.0	1	03/07/22	03/07/22 14:24	1070
3,3-Dichlorobenzidine	ND	ug/L	1.0	1	03/07/22	03/07/22 14:24	1070
2,4-Dichlorophenol	ND	ug/L	1.0	1	03/07/22	03/07/22 14:24	1070
Diethyl phthalate	ND	ug/L	1.0	1		03/07/22 14:24	1070
Dimethyl phthalate	ND	ug/L	1.0	1		03/07/22 14:24	1070
2,4-Dimethylphenol	ND	ug/L	1.0	1		03/07/22 14:24	1070
4,6-Dinitro-2-methyl phenol	ND	vg/L	5.0	1		03/07/22 14:24	1070
2,4-Dinitrophenol	ND	ug/L	5.0	1	03/07/22	03/07/22 14:24	1070



Project Name: Byrd Park PSS Project No : 27030402

Certificate of Analysis

 Sample ID: B-3
 Date/Time Sampled: 03/02/2022 16:00
 PSS Sample ID: 22030402-002

 Matrix: GROUND WATER
 Date/Time Received: 03/04/2022 11:00

 TCL Semivolatile Organic Compounds
 Analytical Method: SW-846 8270 E
 Preparation Method: SW3510C

 Qualifier(s): See Batch 192086 on Case Narrative.
 Result
 Units
 RL Flag
 Dif
 Prepared
 Analyzed
 Analyst

	Result	Units	RL	Flag Dil	Prepared	Analyzed /	Analyst
2,4-Dinitrotoluene	ND	ug/L	2.0	1	03/07/22	03/07/22 14:24	1070
2,6-Dinitrotoluene	ND	ug/L	2.0	1	03/07/22	03/07/22 14:24	1070
Fluoranthene	ND	ug/L	0.25	1	03/07/22	03/07/22 14:24	1070
Fluorene	ND	ug/L	0.25	1	03/07/22	03/07/22 14:24	1070
Hexachlorobenzene	ND	ug/L	1.0	1	03/07/22	03/07/22 14:24	1070
Hexachlorobutadiene	ND	ug/L	1.0	1	03/07/22	03/07/22 14:24	1070
Hexachlorocyclopentadiene	ND	ug/L	2.0	1	03/07/22	03/07/22 14:24	1070
Hexachloroethane	ND	ug/L	1.0	1	03/07/22	03/07/22 14:24	1070
Indeno(1,2,3-c,d)Pyrene	ND	ug/L	0.25	1	03/07/22	03/07/22 14:24	1070
Isophorone	ND	ug/L	1.0	1	03/07/22	03/07/22 14:24	1070
2-Methylnaphthalene	ND	ug/L	0.25	1	03/07/22	03/07/22 14:24	1070
2-Methyl phenol	ND	ug/L	1.0	1	03/07/22	03/07/22 14:24	1070
3&4-Methylphenol	ND	ug/L	1.0	1	03/07/22	03/07/22 14:24	1070
Naphthalene	ND	ug/L	0.25	1	03/07/22	03/07/22 14:24	1070
2-Nitroaniline	ND	ug/L	2.0	1	03/07/22	03/07/22 14:24	1070
3-Nitroaniline	ND	ug/L	2.0	1	03/07/22	03/07/22 14:24	1070
4-Nitroaniline	ND	ug/L	2.0	1	03/07/22	03/07/22 14:24	1070
Nilrobenzene	ND	ug/L	1.0	1	03/07/22	03/07/22 14:24	1070
2-Nitrophenol	ND	ug/L	1.0	1	03/07/22	03/07/22 14:24	1070
4-Nitrophenol	ND	ug/L	5.0	1	03/07/22	03/07/22 14:24	1070
N-Nitrosodi-n-propyl amine	ND	ug/L	1.0	1	03/07/22	03/07/22 14:24	1070
N-Nitrosodiphenylamine	ND	ug/L	1.0	1	03/07/22	03/07/22 14:24	1070
Di-n-octyl phthalale	ND	ug/L	2.0	1	03/07/22	03/07/22 14:24	1070
Pentachlorophenol	ND	ug/L	2.0	1	03/07/22	03/07/22 14:24	1070
Phenanthrene	ND	ug/L	0.25	1	03/07/22	03/07/22 14:24	1070
Phenol	ND	ug/L	1.0	1	03/07/22	03/07/22 14:24	1070
Pyrene	ND	ug/L	0.25	1	03/07/22	03/07/22 14:24	1070
Pyridine	ND	սց/Լ	1.0	1	03/07/22	03/07/22 14:24	1070
2,4,5-Trichlorophenol	ND	ug/L	1.0	1	03/07/22	03/07/22 14:24	1070
2,4,6-Trichlorophenoł	ND	ug/L	1.0	1	03/07/22	03/07/22 14:24	1070



Project Name: Byrd Park PSS Project No.: 22030402

.

Sample ID: B-3	D	ate/Tin	ne Sampled: 03/0	2/2022 16:00	PSS Sample ID: 22030402-002						
Matrix: GROUND WATER	D	ate/Tin	ne Received: 03/0	04/2022 11:00							
TCL Semivolatile Organic Compounds	emivolatile Organic Compounds Analytical Me			F	Preparation Metho	od: SW3510C					
Qualifier(s) See Batch 192086 on Case Narrative.											
Surrogate(s)	Recovery		Limits								
2-Fluorobiphenyl	65	%	53-103	ť	03/ 07 /22	03/07/22 14:24	1070				
2-Fluorophenol	56	%	56-104	1	03/07/22	03/07/22 14:24	1070				
Nitrobenzene-d5	59	%	44-103	1	03/07/22	03/07/22 14:24	1070				
Phenol-d6	64	%	47-108	t	03/07/22	<i>03/</i> 07/22 14:2 4	1070				
Terphenyl-D14	102	%	69-111	1	03/07/22	03/07/22 14:24	1070				
2,4,6-Tribromophenol	87	%	42-118	1	03/07/22	03/07/22 14:24	1070				



Project Name: Byrd Park PSS Project No.: 22030402

-

Certificate of Analysis


 Sample ID: B-4
 Date/Time Sampled: 03/02/2022 16:00
 PSS Sample ID: 22030402-003

 Matrix: GROUND WATER
 Date/Time Received: 03/04/2022 11:00

 TCL. Semivolatile Organic Compounds
 Analytical Method: SW-846 8270 E
 Preparation Method: SW3510C

 Qualifier(s): See Batch 192086 on Case Narrative.
 Preparation Method: SW3510C

	Result	Units	RL	Flag Dil	Prepared	Analyzed	Analyst
Acenaphthene	ND	ug/L	0.25	1	03/07/22	03/07/22 14:52	1070
Acenaphthylene	0.53	ug/L	0.25	1	03/07/22	03/07/22 14:52	1070
Acetophenone	ND	ug/L	1.0	1	03/07/22	03/07/22 14:52	1070
Anthracene	ND	ug/L	0.25	1	03/07/22	03/07/22 14:52	1070
Atrazine	ND	ug/L	2.0	1	03/07/22	03/07/22 14:52	1070
Bonzo(a)anthracene	1.4	ug/L	0.25	1	03/07/22	03/07/22 14:52	1070
Benzo(a)pyrene	2.5	ug/E	0.25	1	03/07/22	03/07/22 14:52	1070
Benzo(b)fluoranthene	1.9	ug/E	0.25	1	03/07/22	03/07/22 14:52	1070
Benzo(g,h,i)perylene	1.4	ug/L	0.25	1	03/07/22	03/07/22 14:52	1070
Benzo(k)fluoranthene	2.1	ug/L	0.25	1	03/07/22	03/07/22 14:52	1070
Biphenyl (Diphenyl)	ND	ug/L	1.0	1	03/07/22	03/07/22 14:52	1070
Butyl benzyl phthalate	ND	ug/L	1.0	1	03/07/22	03/07/22 14:52	1070
bis(2-chloroethoxy) methane	ND	ug/L	1.0	1	03/07/22	03/07/22 14:52	1070
bis(2-chloroethyl) ether	ND	ug/L	1.0	1	03/07/22	03/07/22 14:52	1070
bis(2-chloroisopropyl) ether	ND	ug/L	1.0	1	03/07/22	03/07/22 14:52	1070
bis(2-ethylhexyl) phthalate	ND	ug/L	1.0	1	03/07/22	03/07/22 14:52	1070
4-Bromophenylphenyl ether	ND	ug/L	1.0	1	03/07/22	03/07/22 14:52	1070
Di-n-butyl phthalate	ND	ug/L	1.0	1	03/07/22	03/07/22 14:52	1070
Carbazole	ND	ug/L	1.0	1	03/07/22	03/07/22 14:52	1070
Caprolaciam	ND	ug/L	2.0	1	03/07/22	03/07/22 14:52	1070
4-Chloro-3-metbyl phenol	ND	ug/L	1.0	1	03/07/22	03/07/22 14:52	1070
4-Chloroaniline	ND	ug/L	1.0	1	03/07/22	03/07/22 14:52	1070
2-Chloronaphthalene	ND	ug/L	1.0	1	03/07/22	03/07/22 14:52	1070
2-Chlorophenol	ND	ug/L	1.0	1	03/07/22	03/07/22 14:52	1070
4-Chlorophenyl Phenyl ether	ND	ug/L	1.0	1	03/07/22	03/07/22 14:52	1070
Chrysene	1.5	ug/L	0.25	1		03/07/22 14:52	1070
Dibenz(a,h)Anthracene	0.51	ug/L	0.25	1	03/07/22	03/07/22 14:52	1070
Dibenzofuran	ND	ug/L	1.0	1	03/07/22	03/07/22 14:52	1070
3,3-Dichlorobenzidine	ND	ug/L	1.0	1	03/07/22	03/07/22 14:52	1070
2,4-Dichlorophenol	ND	ug/L	1.0	1	03/07/22	03/07/22 14:52	1070
 Diethyl phthalale 	ND	ug/L	1.0	1		03/07/22 14:52	1070
Dimethyl phthalate	ND	ug/L	1.0	1		03/07/22 14:52	1070
2,4-Dimethylphenol	ND	ug/L	1.0	1		03/07/22 14:52	1070
4,6-Dinitro-2-methyl phenol	ND	ug/L	5.0	1		03/07/22 14:52	1070
2,4-Dinitrophenol	ND	ug/L	5.0	1	03/07/22	03/07/22 14:52	1070



Project Name: Byrd Park PSS Project No.: 22030402

Date/Time Sampled: 03/02/2022 16:00 PSS Sample ID: 22030402-003 Sample ID: B-4 Date/Time Received: 03/04/2022 11:00 Matrix: GROUND WATER TCL Semivolatile Organic Compounds

Analytical Method: SW-846 8270 E

Preparation Method: SW3510C

Qualifier(s): See Batch 192086 on Case Narrative

	Result	Units	RL	Flag Dil	Prepared	Analyzed	Analyst
2,4-Dinitrololuene	ND	ug/L	2.0	1	03/07/22	03/07/22 14:52	1070
2,6-Dinitrololuene	ND	ug/L	2.0	1	03/07/22	03/07/22 14:52	1070
Fluoranthene	2. 0	ug/L	0.25	1	03/07/22	03/07/22 14:52	1070
Fluorene	ND	ug/L	0.25	1	03/07/22	03/07/22 14:52	1070
Hexachtorobenzene	ND	ug/L	1.0	1	03/07/22	03/07/22 14:52	1070
Hexachlorobutadiene	ND	ug/L	1.0	1	03/07/22	03/07/22 14:52	1070
Hexachlorocyclopentadiene	ND	og/L	2.0	1	03/07/22	03/07/22 14:52	1070
Hexachloroethane	ND	ug/L	1.0	1	03/07/22	03/07/22 14:52	1070
Indeno(1,2,3-c,d)Pyrene	1.6	ug/L	0.25	1	03/07/22	03/07/22 14:52	1070
Isophorone	ND	ug/L	1.0	1	03/07/22	03/07/22 14:52	1070
2-Melhylnaphthalene	ND	ug/L	0.25	1	03/07/22	03/07/22 14:52	1070
2-Methyl phenol	ND	ug/L	1.0	1	03/07/22	03/07/22 14:52	1070
3&4-Methylphenol	ND	ug/L	1.0	1	03/07/22	03/07/22 14:52	1070
Naphthalene	ND	ug/L	0.25	1	03/07/22	03/07/22 14:52	1070
2-Nitroaniline	ND	ug/L	2.0	1	03/07/22	03/07/22 14:52	1070
3-Nitroaniline	ND	ug/L	2.0	1	03/07/22	03/07/22 14:52	1070
4-Nitroaniline	ND	ug/L	2.0	1	03/07/22	03/07/22 14:52	1070
Nitrobenzene	ND	ug/L	1.0	1	03/07/22	03/07/22 14:52	1070
2-Nitrophenol	ND	ug/L	1.0	1	03/07/22	03/07/22 14:52	1070
4-Nitrophenol	ND	ug/L	5.0	1	03/07/22	03/07/22 14:52	1070
N-Nitrosodi-n-propyl amine	ND	ug/L	1.0	1	03/07/22	03/07/22 14:52	1070
N-Nitrosodiphenylamine	ND	ug/L	1.0	1	03/07/22	03/07/22 14:52	1070
Di-n-octyl phthalate	ND	ug/L	2.0	1	03/07/22	03/07/22 14:52	1070
Pentachlorophenol	ND	ug/L	2.0	1	03/07/22	03/07/22 14:52	1070
Phenanthrene	0.29	ug/L	0.25	1	03/07/22	03/07/22 14:52	1070
Phenol	ND	ug/L	1.0	1	03/07/22	03/07/22 14:52	1070
Pyrene	2.3	ug/L	0.25	1	03/07/22	03/07/22 14:52	1070
Pyridine	ND	ug/L	1.0	1	03/07/22	03/07/22 14:52	1070
2,4,5-Trichlorophenol	ND	ug/L	1.0	1	03/07/22	03/07/22 14:52	1070
2,4.6-Trichlorophenol	ND	ug/L	1.0	1	03/07/22	03/07/22 14:52	1070

 \mathbf{P}_{B} $\mathbf{\hat{S}}_{\mathrm{exc}} \approx 100$ Second

Project Name: Byrd Park PSS Project No.: 22030402

Sample ID: B-4 Matrix: GROUND WATER			•	3/02/2022 16:00 PSS Sample ID: 22030402-00 3/04/2022 11:00				
TCL Semivolatile Organic Compounds	Analytical	Method	I: SW-846 8270 E		Preparation Metho	od: SW3510C		
Qualifier(s): See Batch 192086 on Case Narr								
Surrogate(s)	Recovery		Limits					
2-Fluorobiphenyl	73	%	53-103	1	03/07/22	03/07/22 14:52	1070	
2-Fluorophenol	61	%	56-104	1	03/07/22	03/07/22 14:52	1070	
Nitrobenzene-d5	67	%	44-103	7	03/07/22	03/07/22 14:52	1070	
Phenol-d6	72	%	47-108	1	03/07/22	03/07/22 14:52	1070	
Terphenyl-D14	104	%	69-111	1	03/07/22	03/07/22 14:52	1070	
2,4,6-Tribromophenol	86	%	42-118	1	03/07/22	03/07/22 14:52	1070	

Pass Stave and \mathbf{S}_{i}

Date/Time Sampled: 03/02/2022 16:00 PSS Sample ID: 22030402-004

Project Name: Byrd Park PSS Project No.: 22030402

Sample ID: B-8

4,6-Dinitro-2-methyl phenol

2,4-Dinitrophenol

	,			1. 03/04/2022 10:00 1 00 00mpie 10. 2200040							
Matrix: GROUND WATER				03/04/2022 11:							
TCL Semivolatile Organic Compounds		I Method: 3	SW-846 8270	E	Preparation Mell	tod: SW3510C					
Qualifier(s): See Batch 192086 on Case Narrat	ive.										
	Result	Units	RĻ	Flag Dil	Prepared	Analyzed	Analyst				
Acenaphthene	ND	ug/L	0.25	1	03/07/22	03/07/22 15:21	1070				
Acenaphthylene	ND	ug/L	0.25	1	03/07/22	03/07/22 15:21	1070				
Acetophenone	ND	ug/L	1.0	1	03/07/22	03/07/22 15:21	1 1070				
Anlhracene	ND	ug/L	0.25	1	03/07/22	03/07/22 15:21	1 1070				
Atrazine	ND	ug/L	2.0	1	03/07/22	03/07/22 15:21	1 1070				
Benzo(a)anthracene	ND	ug/L	0.25	1	03/07/22	03/07/22 15:21	1 1070				
Benzo(a)pyrene	ND	ug/L	0.25	1	03/07/22	03/07/22 15:2	1070				
Benzo(b)/luoranthenc	ND	ug/L	0.25	1	03/07/22	03/07/22 15:21	1 1070				
Benzo(g,h.i)perylene	ND	ug/L	0.25	1	03/07/22	03/07/22 15:2	1 1070				
Benzo(k)fluoranthene	ND	ug/L	0.25	1	03/07/22	03/07/22 15:21	1 1070				
Biphenyl (Diphenyl)	ND	ug/L	1.0	1	03/07/22	03/07/22 15:21	1 1070				
Butyl benzyl phthalate	ND	ug/L	1.0	1	03/07/22	03/07/22 15:21	1 1070				
bis(2-chloroethoxy) methane	ND	ug/L	1.0	1	03/07/22	03/07/22 15:21	1 1070				
bis(2-chloroethyl) elher	ND	ug/L	1.0	1	03/07/22	03/07/22 15:21	1 1070				
bis(2-chloroisopropyl) ether	ND	ug/L	1.0	1	03/07/22	03/07/22 15:21	1 1070				
bis(2-ethylhexyl) phthalate	ND	ug/L	1.0	1	03/07/22	03/07/22 15:21	1 1070				
4-Bromophenylphenyl ether	ND	ug/L	1.0	1	03/07/22	03/07/22 15:21	1 1070				
Di-n-butyl phthalate	ND	ug/L	1.0	1	03/07/22	03/07/22 15:21	1 1070				
Carbazole	ND	ug/L	1.0	1	03/07/22	03/07/22 15:21	1 1070				
Caprolactam	ND	ug/L	2.0	1	03/07/22	03/07/22 15:21	1 1070				
4-Chloro-3-methyl phenol	ND	ug/L	1.0	1	03/07/22	03/07/22 15:21	1 1070				
4-Chloroaniline	ND	ug/L	1.0	1	03/07/22	03/07/22 15:21	1 1070				
2-Chloronaphthalene	ND	ug/L	1.0	1	03/07/22	03/07/22 15:21	1 1070				
2-Chlorophenol	ND	ug/L	1.0	1	03/07/22	03/07/22 15:21	1 1070				
4-Chlorophenyl Phenyl ether	ND	ug/L	1.0	1		03/07/22 15:21					
Chrysene	ND	ug/L	0.25	1	03/07/22	03/07/22 15:21	1 1070				
Dibenz(a,h)Anthracene	ND	ug/L	0.25	1		03/07/22 15:21					
Dibenzofuran	ND	ug/L	1.0	1		03/07/22 15:21					
3,3-Dichlorobenzidine	ND	ug/L	1.0	1		03/07/22 15:21					
2,4-Dichlorophenol	ND	ug/L	1.0	1		03/07/22 15:21					
Diethyl phthalate	1.5	ug/L	1.0	1		03/07/22 15:21					
Dimethyl phthalate	ND	ug/L	1.0	1		03/07/22 15:21					
2,4-Dimethylphenol	ND	ug/L	1.0	1	03/07/22	03/07/22 15:21	1 1070				

ND

ND

ug/L ug/L 5.0

5.0

1

1

Version 1.000

03/07/22 03/07/22 15:21 1070

03/07/22 03/07/22 15:21 1070



Project Name: Byrd Park PSS Project No.: 22030402

Date/Time Sampled: 03/02/2022 16:00 PSS Sample ID: 22030402-004 Sample ID: B-8 Date/Time Received: 03/04/2022 11:00 Matrix: GROUND WATER Analytical Method: SW-846 8270 E TCL Semivolatile Organic Compounds Preparation Method: SW3510C Qualifier(s): See Batch 192086 on Case Narrabye. Result Units RL Flag Dil Prepared Analyzed Analyst ND 2.0 1 03/07/22 03/07/22 15:21 1070 2.4-Dinitrotoluene uq/L

2,6-Dinitrotoluene	ND	ug/L	2.0	1	03/07/22	03/07/22 15:21	1070
Fluoranthene	ND	ug/L	0.25	1	03/07/22	03/07/22 15:21	1070
Fluorene	ND	ug/L	0.25	1	03/07/22	03/07/22 15:21	1070
Hexachlorobenzene	ND	ug/L	1.0	1	03/07/22	03/07/22 15:21	1070
Hexachlorobutadiene	ND	ug/L	1.0	1	03/07/22	03/07/22 15:21	1070
Hexachlorocyclopentadiene	ND	ug/L	2.0	1	03/07/22	03/07/22 15:21	1070
Hexachloroethane	ND	ug/L	1.0	1	03/07/22	03/07/22 15:21	1070
Indeno(1,2,3-c,d)Pyrene	ND	ug/L	0.25	1	03/07/22	03/07/22 15:21	1070
Isophorone	ND	ug/L	1.0	1	03/07/22	03/07/22 15:21	1070
2-Methylnaphthalene	ND	ug/L	0.25	1	03/07/22	03/07/22 15:21	1070
2-Methyl phenol	ND	ug/L	1.0	1	03/07/22	03/07/22 15:21	1070
3&4-Methylphenol	ND	ug/L	1.0	1	03/07/22	03/07/22 15:21	1070
Naphihalene	ND	ug/L	0.25	1	03/07/22	03/07/22 15:21	1070
2-Nitroaniline	ND	ug/L	2.0	1	03/07/22	03/07/22 15:21	1070
3-Nitroaniline	ND	ug/L	2.0	1	03/07/22	03/07/22 15:21	1070
4-Nitroaniline	ND	ug/L	2.0	1	03/07/22	03/07/22 15:21	1070
Nitrobenzene	ND	ug/L	1.0	1	03/07/22	03/07/22 15:21	1070
2-Nitrophenol	ND	ug/L	1.0	1	03/07/22	03/07/22 15:21	1070
4-Nitrophenol	ND	ug/L	5.0	1	03/07/22	03/07/22 15:21	1070
N-Nitrosodi-n-propyl amine	ND	ug/L	1.0	1	03/07/22	03/07/22 15:21	1070
N-Nitrosodiphenylamine	ND	ug/L	1.0	1	03/07/22	03/07/22 15:21	1070
Di-n-octyl phthalate	ND	ug/L	2.0	1	03/07/22	03/07/22 15:21	1070
Pentachlorophenol	ND	ug/L	2.0	1	03/07/22	03/07/22 15:21	1070
Phenanthrene	ND	ug/L	0.25	1	03/07/22	03/07/22 15:21	1070
Phenol	ND	ug/L	1.0	1	03/07/22	03/07/22 15:21	1070
Pyrene	ND	ug/L	0.25	1	03/07/22	03/07/22 15:21	1070
Pyridine	ND	ug/L	1.0	1	03/07/22	03/07/22 15:21	1070
2,4,5-Trichlorophenol	ND	ug/L	1.0	1	03/07/22	03/07/22 15:21	1070
2,4,6-Trichlorophenol	ND	ug/L	1.0	1	03/07/22	03/07/22 15:21	1070

Past $\mathbf{S}_{1,2,2,1,1,0,0}$ $\mathbf{S}_{\mathrm{B}} = \mathbf{s}$

Project Name: Byrd Park PSS Project No.: 22030402

Sample ID: B-8 Matrix: GROUND WATER			me Sampled: 03/02/ me Received: 03/04/		,	ID: 22030402-	004
TCL Semivolatile Organic Compounds	Analytical	Metho	d: SW-846 8270 E		Preparation Method: SW3510C		
Qualifier(s): See Batch 192086 on Case Nam	ative.						
Surrogate(s)	Recovery		Limits				
2-Fluorobiphenyl	81	%	53-103	1	03/07/22	03/07/22 15:21	1070
2-Fluorophenol	69	%	56-104	1	03/07/22	03/07/22 15:21	1070
Nitrobenzene-d5	75	%	44-103	1	03/07/22	03/07/22 15:21	1070
Phenol-d6	79	%	47-108	1	03/07/22	03/07/22 15:21	1070
Terphonyl-D14	106	%	69-111	1	03/07/22	03/07/22 15:21	1070
2,4,6-Tubromophenol	96	%	42-118	1	03/07/22	03/07/22 15:21	1070



Project Name: Byrd Park PSS Project No : 22030402

Sample ID; B-10 Matrix: GROUND WATER			Sampled: Received:			•	e ID: 2203040	2-005
TCL Semivolatile Organic Compounds	Analytica	Method: S	W-846 8270	E		Preparation Mell	nod: SW3510C	
Qualifier(s): See Batch 192086 on Case Narra	live.							
	Result	Units	RL	Flag	Dil	Prepared	Analyzed	Analyst
Acenaphthene	ND	ug/L	0.25		1	03/07/22	03/07/22 15:4	9 1070
Acenaphthylene	ND	ug/L	0.25		1	03/07/22	03/07/22 15:4	9 1070
Acelophenone	ND	ug/L	1.0		1	03/07/22	03/07/22 15:4	9 1070
Anthracene	ND	ug/L	0.25		1	03/07/22	03/07/22 15:4	9 1070
Atrazine	ND	ug/L	2.0		1	03/07/22	03/07/22 15:4	9 1070
Benzo(a)anthracene	ND	ug/L	0.25		1	03/07/22	03/07/22 15:4	9 1070
Benzo(a)pyrene	ND	ug/L	0.25		1	03/07/22	03/07/22 15:4	9 1070
Benzo(b)fluoranthene	ND	ug/L	0.25		1	03/07/22	03/07/22 15:4	9 1070
Benzo(g,h,i)perylene	ND	ug/L	0.25		1	03/07/22	03/07/22 15:4	9 1070
Benzo(k)fluoranthene	ND	ug/L	0.25		1	03/07/22	03/07/22 15:4	9 1070
							******	~

Demotolohytene	140	agre	0.20	1	0000000		
Benzo(b)fluoranthene	ND	ug/L	0.25	1	03/07/22	03/07/22 15:49	1070
Benzo(g,h,i)perylene	ND	ug/L	0.25	1	03/07/22	03/07/22 15:49	1070
Benzo(k)fluoranthene	ND	ug/L	0.25	1	03/07/22	03/07/22 15:49	1070
Biphenyl (Diphenyl)	ND	ug/L	1.0	1	03/07/22	03/07/22 15:49	1070
Butyl benzyl phthalate	ND	ug/L	1.0	1	03/07/22	03/07/22 15:49	1070
bis(2-chloroelhoxy) methane	ND	ug/L	1.0	1	03/07/22	03/07/22 15:49	1070
bis(2-chloroethyl) ether	ND	ug/L	1.0	1	03/07/22	03/07/22 15:49	1070
bis(2-chloroisopropyl) ether	ND	ug/L	1.0	1	03/07/22	03/07/22 15:49	1070
bis(2-ethylhexyl) phthalate	ND	ug/L	1.0	1	03/07/22	03/07/22 15:49	1070
4-Bromophenylphenyl ether	ND	ug/L	1.0	1	03/07/22	03/07/22 15:49	1070
Di-n-butyl phthalate	ND	ug/L	1.0	1	03/07/22	03/07/22 15:49	1070
Carbazole	ND	ug/L	1.0	1	03/07/22	03/07/22 15:49	1070
Caprolactam	ND	ug/L	2.0	1	03/07/22	03/07/22 15:49	1070
4-Chloro-3-methyl phenol	ND	ug/L	1.0	1	03/07/22	03/07/22 15:49	1070
4-Chloroaniline	ND	ug/L	1.0	1	03/07/22	03/07/22 15:49	1070
2-Chloronaphthalene	ND	ug/L	1.0	1	03/07/22	03/07/22 15:49	1070
2-Chlorophenol	ND	ug/L	1.0	1	03/07/22	03/07/22 15:49	1070
4-Chlorophenyl Phenyl ether	ND	ug/L	1.0	1	03/07/22	03/07/22 15:49	1070
Chrysene	ND	ug/L	0.25	1	03/07/22	03/07/22 15:49	1070
Dibenz(a,h)Anthracene	ND	ug/L	0.25	1	03/07/22	03/07/22 15:49	1070
Dibenzofuran	ND	ug/L	1.0	1	03/07/22	03/07/22 15:49	1070
3,3-Dichlorobenzidine	ND	ug/L	1.0	1	03/07/22	03/07/22 15:49	1070
2,4-Dichlorophenol	ND	ug/L	1.0	1	03/07/22	03/07/22 15:49	1070
Diethyl phthalate	ND	ug/L	1.0	1	03/07/22	03/07/22 15:49	1070
Dimethyl phthalate	ND	ug/L	1.0	1	03/07/22	03/07/22 15:49	1070
2,4-Dimethylphenol	ND	ug/L	1.0	1	03/07/22	03/07/22 15:49	1070
4.6-Dinitro-2-methyl phenol	ND	ug/L	5.0	1	03/07/22	03/07/22 15:49	1070
2,4-Dinitrophenol	ND	ug/L	5.0	1	03/07/22	03/07/22 15:49	1070

 $\mathbf{\hat{P}}_{\mathrm{EM}}$ Service 40 S.

Project Name: Byrd Park PSS Project No.: 22030402

Pyrene

Pyridine

2,4,5-Trichlorophenol

2,4,6-Trichlorophenol

Certificate of Analysis

Sample ID: B-10	Date/Time Sampled: Date/Time Received:				•	-005	
Matrix: GROUND WATER TCL Semivolatile Organic Compounds			SW-846 8270		Preparation Met	bod: \$W2610C	
Qualifier(s): See Batch 192086 on Case Narratio	-	nvietnou: -	540-040 0270	12	Ртерагацой імец	100. 34435100	
Qualiter(s). See batch 152000 on Case Warrate	ve.						
	Result	Units	RL	Flag Dil	Prepared	Analyzed	Analyst
2,4-Dinitrololuene	ND	ag/L	2.0	1	03/07/22	03/07/22 15:49	1070
2,6-Dinitrololuene	ND	ug/L	2.0	1	03/07/22	03/07/22 15:49	1070
Fluoranthene	ND	ug/L	0.25	1	03/07/22	03/07/22 15:49	1070
Fluorene	ND	ug/L	0.25	1	03/07/22	03/07/22 15:49	1070
Hexachlorobenzene	ND	ug/L	1.0	1	03/07/22	03/07/22 15:49	1070
Hexachlorobutadiene	ND	ug/L	1.0	1	03/07/22	03/07/22 15:49	1070
Hexachlorocyclopentadiene	ND	ug/L	2.0	1	03/07/22	03/07/22 15:49	1070
Hexachloroethane	ND	ug/L	1.0	1	03/07/22	03/07/22 15:49	1070
Indeno(1,2,3-c,d)Pyrene	ND	ug/L	0.25	1	03/07/22	03/07/22 15:49	1070
Isophorone	ND	ug/L	1.0	1	03/07/22	03/07/22 15:49	1070
2-Methylnaphthalene	ND	ug/L	0.25	1	03/07/22	03/07/22 15:49	1070
2-Methyl phenol	ND	ug/L	1.0	1	03/07/22	03/07/22 15:49	1070
3&4-Methylphenol	ND	ug/L	1.0	1	03/07/22	03/07/22 15:49	1070
Naphthalene	ND	ug/L	0.25	1	03/07/22	03/07/22 15:49	1070
2-Nitroaniline	ND	ug/L	2.0	1	03/07/22	03/07/22 15:49	1070
3-Nitroaniline	ND	ug/L	2.0	1	03/07/22	03/07/22 15:49	1070
4-Nitroaniline	ND	ug/L	2.0	1	03/07/22	03/07/22 15:49	1070
Nitrobenzene	ND	ug/L	1.0	1	03/07/22	03/07/22 15:49	1070
2-Nitrophenol	ND	ug/L	1.0	1	03/07/22	03/07/22 15:49	1070
4-Nitrophenol	ND	ug/L	5.0	1	03/07/22	03/07/22 15:49	1070
N-Nitrosodi-n-propyl amine	ND	ug/L	1.0	1	03/07/22	03/07/22 15:49	1070
N-Nitrosodiphenylamine	ND	ug/L	1.0	1	03/07/22	03/07/22 15:49	1070
Di-n-octyl phthalate	ND	ug/L	2.0	1	03/07/22	03/07/22 15:49	1070
Pentachlorophenol	ND	ug/L	2.0	1	03/07/22	03/07/22 15:49	1070
Phenanthrene	ND	ug/L	0.25	1	03/07/22	03/07/22 15:49	1070
Phenol	ND	ug/L	1.0	1	03/07/22	03/07/22 15:49	1070

0.25

1.0

1.0

1.0

ND.

ND

ND

ND

ug/L

ug/L

ug/L

ug/L

03/07/22 03/07/22 15:49 1070

03/07/22 03/07/22 15:49 1070

03/07/22 03/07/22 15:49 1070

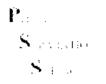
03/07/22 03/07/22 15:49 1070

1 1

1

1

1



Project Name: Byrd Park PSS Project No.: 22030402

Sample ID: B-10 Matrix: GROUND WATER			•	03/02/2022 16:00 PSS Sample ID: 22030402-0 03/04/2022 11:00				
TCL Semivolatile Organic Compounds	Analytical M	Aethoo	I: SW-846 8270	E	Preparation Metho	d: SW3510C		
Qualifier(s): See Batch 192086 on Case Narra	ative.							
Surrogate(s)	Recovery		Limits					
2-Fluorobiphenyl	80	%	53-103	1	03/07/22	03/07/22 15:49	1070	
2-Fluorophenol	64	%	56-104	1	03/07/22	01/07/22 15:49	1070	
Nitrobenzene-d5	20	%	44-103	1	03/07/22	03/07/22 15:49	1070	
Phenol-d6	76	%	47-108	1	03/07/22	03/07/22 15:49	1070	
Terphenyl-D14	100	%	69-111	1	03/07/22	03/07/22 15:49	1070	
2,4.6-Tribromophenol	90	%	42-118	1	03/07/22	03/07/22 15:49	1070	

 \mathbf{P}_{H} $\mathbf{S}_{\mathrm{exc}}(\mathbf{x}) = \mathbf{0}$ $S \sim 1$

Project Name: Byrd Park PSS Project No.: 22030402

Certificate of Analysis

 Sample ID: B-11
 Date/Time Sampled: 03/02/2022 16:00
 PSS Sample ID: 22030402-006

 Matrix: GROUND WATER
 Date/Time Received: 03/04/2022 11:00

 TCL Semivolatile Organic Compounds
 Analytical Method: SW-846 8270 E
 Preparation Method: SW3510C

 Quatilier(s): See Batch 192086 on Case Narrative.
 Preparation Method: SW3510C

	Result	Units	RL	Flag Dil	Prepared	Analyzed	Analyst
Acenaphthene	ND	ug/L	0.26	1	03/07/22	03/07/22 16:18	1070
Acenaphthylene	ND	ug/L	0.26	1	03/07/22	03/07/22 16:18	1070
Acetophenone	ND	ug/L	1.0	1	03/07/22	03/07/22 16:18	1070
Anthracene	ND	ug/L	0.26	1	03/07/22	03/07/22 16:18	1070
Atrazine	ND	ug/L	2.0	1	03/07/22	03/07/22 16:18	1070
Benzo(a)anthracene	ND	ug/L	0.26	1	03/07/22	03/07/22 16:18	1070
Benzo(a)pyrene	ND	ug/L	0.26	1	03/07/22	03/07/22 16:18	1070
Benzo(b)fluoranthene	ND	ug/L	0.26	1	03/07/22	03/07/22 16:18	1070
Benzo(g,h,i)perylene	ND	ug/L	0.26	1	03/07/22	03/07/22 16:18	1070
Benzo(k)fluoranthene	ND	ug/L	0.26	1	03/07/22	03/07/22 16:18	1070
Biphenyl (Diphenyl)	ND	ug/L	1.0	1	03/07/22	03/07/22 16:18	1070
Butyl benzyl phihalate	ND	ug/L	1.0	1	03/07/22	03/07/22 16:18	1070
bis(2-chloroethoxy) melhane	ND	ug/L	1.0	1	03/07/22	03/07/22 16:18	1070
bis(2-chloroethyl) ether	ND	ug/L	1.0	1	03/07/22	03/07/22 16:18	1070
bis(2-chloroisopropyl) ether	ND	ug/L	1.0	1	03/07/22	03/07/22 16:18	1070
bis(2-ethylhexyl) phthalate	ND	ug/L	1.0	1	03/07/22	03/07/22 16:18	1070
4-Bromophenylphenyl ether	ND	ug/L	1.0	1	03/07/22	03/07/22 16:18	1070
Di-n-butyl phthalate	ND	ug/L	1.0	1	03/07/22	03/07/22 16:18	1070
Carbazole	ND	ug/L	1.0	1	03/07/22	03/07/22 16:18	1070
Caprolactam	ND	ug/L	2.0	1	03/07/22	03/07/22 16:18	1070
4-Chloro-3-methyl phenol	ND	ug/L	1.0	1	03/07/22	03/07/22 16:18	1070
4-Chloroaniline	ND	ug/L	1.0	1	03/07/22	03/07/22 16:18	1070
2-Chloronaphthalene	ND	ug/L	1.0	1	03/07/22	03/07/22 16:18	1070
2-Chlorophenol	ND	ug/L	1.0	1	03/07/22	03/07/22 16:18	1070
4-Chlorophenyl Phenyl ether	ND	ug/L	1.0	1	03/07/22	03/07/22 16:18	1070
Chrysene	ND	ug/L	0.26	1	03/07/22	03/07/22 16:18	1070
Dibenz(a,h)Anthracene	ND	ug/L	0.26	1	03/07/22	03/07/22 16:18	1070
Dibenzofuran	ND	ug/L	1.0	1	03/07/22	03/07/22 16:18	1070
3,3-Dichlorobenzidine	ND	ug/L	1.0	1		03/07/22 16:18	1070
2,4-Dichlorophenol	ND	ug/L	1.0	1	03/07/22	03/07/22 16:18	1070
Diethyl phlhalate	ND	ug/L	1.0	1	03/07/22	03/07/22 16:18	1070
Dimethyl phthalate	ND	ug/L	1.0	1		03/07/22 16:18	1070
2,4-Dimethylphenol	ND	ug/L	1.0	1		03/07/22 16:18	1070
4,6-Dinitro-2-methyl phenol	ND	ug/L	5.1	1		03/07/22 16:18	1070
2,4-Dinitrophenol	ND	ug/L	5.1	1	03/07/22	03/07/22 16:18	1070

P. . . $S_{\rm CMM, EM}$ N .

Project Name: Byid Park

N-Nitrosodi-n-propyl amine

N-Nitrosodiphenylamine

Di-n-octyl phthalate

Pentachlorophenol

2,4,5-Trichlorophenol

2,4,6-Trichlorophenol

Phenanlhrene

Phenol

Pyrene

Pyridine

Certificate of Analysis

03/07/22 03/07/22 16:18 1070

03/07/22 03/07/22 16:18 1070

03/07/22 03/07/22 16:18 1070

03/07/22 03/07/22 16:18 1070

03/07/22 03/07/22 16:18 1070

03/07/22 03/07/22 16:18 1070

03/07/22 03/07/22 16:18 1070

03/07/22 03/07/22 16:18 1070

03/07/22 03/07/22 16:18 1070

03/07/22 03/07/22 16:18 1070

PSS Project No.: 22030402 PSS Sample ID: 22030402-006 Date/Time Sampled: 03/02/2022 16:00 Sample ID: B-11 Date/Time Received: 03/04/2022 11:00 Matrix: GROUND WATER TCL Semivolatile Organic Compounds Analylical Method: SW-846 8270 E Preparation Method: SW3510C Qualifier(s): See Batch 192086 on Case Narrativo. Result Units RL Flag Dil Prepared Analyzed Analyst :18 1070 18 1070

2,4-Dinitrotoluene	ND	ug/L	2.0	1	03/07/22	03/07/22 16:18	1070
2,6-Dinitrotoluene	ND	ug/L	2.0	1	03/07/22	03/07/22 16:18	1070
Fluorantheno	ND	ug/L	0.26	1	03/07/22	03/07/22 16:18	1070
Fluorone	ND	ug/L	0.26	1	03/07/22	03/07/22 16:18	1070
Hexachlorobenzene	ND	ug/L	1.0	1	03/07/22	03/07/22 16:18	1070
Hexachlorobutadiene	ND	ug/L	1.0	1	03/07/22	03/07/22 16:18	1070
Hexachlorocyclopentadiene	ND	ug/L	2.0	1	03/07/22	03/07/22 16;18	1070
Hexachloroethane	ND	ug/L	1.0	1	03/07/22	03/07/22 16:18	1070
Indeno(1,2,3-c,d)Pyrene	ND	ug/L	0.26	1	03/07/22	03/07/22 16:18	1070
Isophorone	ND	ug/L	1.0	1	03/07/22	03/07/22 16:18	1070
2-Methylnaphthalene	ND	ug/L	0.26	1	03/07/22	03/07/22 16:18	1070
2-Methyl phenol	ND	ug/L	1.0	i	03/07/22	03/07/22 16:18	1070
3&4-Methylphenol	ND	ug/L	1.0	i	03/07/22	03/07/22 16:18	1070
Naphthalene	ND	ug/L	0.26	1	03/07/22	03/07/22 16:18	1070
2-Nitroaniline	ND	ug/L	2.0	1	03/07/22	03/07/22 16:18	1070
3-Nitroaniline	ND	ug/L	2.0	1	03/07/22	03/07/22 16:18	1070
4-Nitroaniline	ND	ug/L	2.0	1	03/07/22	03/07/22 16:18	1070
Nitrobenzene	ND	ug/L	1.0	1	03/07/22	03/07/22 16:18	1070
2-Nitrophenol	ND	ug/L	1.0	1	03/07/22	03/07/22 16:18	1070
4-Nitrophenol	ND	ug/L	5.1	1	03/07/22	03/07/22 16:18	1070

ND

ND

ND

ND

ND

ND

ND

ND

ND

ND.

ug/L

Page 19 of 30

1

1

1

1

1

1

1

1

1

1

1.0

1.0

2.0

2.0

0.26

1.0

0.26

1.0

1.0

1.0

Page Sciencial Same

Project Name: Byrd Park PSS Project No.: 22030402

Sample ID: B-11 Matrix: GROUND WATER								
TCL Semivolatile Organic Compounds	Analytical	Method:	: SW-846 8270 E		Preparation Metho	od: SW3510C		
Qualifier(s): See Batch 192086 on Case Narrative.								
Surrogate(s)	Recovery		Limits					
2-Fluorobiphenyl	74	%	53-103	1	03/07/22	03/07/22 16:18	1070	
2-Fluorophenol	59	%	56-104	1	03/07/22	03/07/22 10:18	1070	
Nitrobenzene-d5	63	%	44-103	1	03/07/22	03/07/22 16:18	1070	
Phenol-d6	72	%	47-108	7	03/07/22	03/07/22 16:18	1070	
Terphenyl-D14	102	%	69-111	1	03/07/22	03/07/22 16:18	1070	
2,4,6-Tribromophenol	86	%	42-118	1	03/07/22	03/07/22 16-18	1070	



Case Narrative

Project Name: Byrd Park PSS Project No.: 22030402

Any holding time exceedances, deviations from the method specifications, regulatory requirements or variations to the procedures outlined in the PSS Quality Assurance Manual are outlined below.

Matrix spike and matrix spike duplicate analyses may not be performed due to insufficient sample quantity. In these instances, a laboratory control sample and laboratory control sample duplicate are analyzed unless otherwise noted or specified in the method.

Sample Receipt:

All sample receipt conditions were acceptable.

Analytical:

TCL Semivolatile Organic Compounds

Batch: 192086

Continuing calibration verification standard (CCV) meets method criteria in that more than 80% of analytes are within acceptance limits, see QC summary.

NELAP accreditation was held for all analyses performed unless noted below. See www.phaseonline.com for complete PSS scope of accreditation.

Pa	
$\mathbf{S}_{\mathrm{sym}}$, Ho
S. P.	.1

Lab Chronology

Project Name: Byrd Park PSS Project No.: 22030402

Method	Client Sample ID	Analysis Type	PSS Sample ID	Mts	Prep Batch	Analytical	Batch	Prepared	Analyzed
1311 A 17 0380 F	0.1	to blad	22020 02 001	11/	01107.1	112004		12/07/2022 10:52	02/02/2022 12:22
SW-846 8270 E	[3-]	Initial	22030402-004	W	89834	192086		03/07/2022 10:52	03/07/2022 13:56
	B-3	Initial	22030402-002	W	89834	192086	()3/07/2022 10:52	03/07/2022 14:24
	B-4	Initial	22030402-003	W	89834	192086	0	03/07/2022 10:52	03/07/2022 14:52
	B-8	Initial	22030402-004	W	89834	192086	(03/07/2022 10:52	03/07/2022 15:21
	B-10	Initial	22030402-005	W	89834	192086	0	03/07/2022 10:52	03/07/2022 15:49
	13-11	Initial	22030402-006	W	89834	192086	0	03/07/2022 10:52	03/07/2022 16:18
	89834-1-BKS	BKS	89834-1-BKS	W	89834	192086	0	03/07/2022 10:52	03/07/2022 19:37
	89834-1-BLK	BLK	89834-1-BLK	W	89834	192086	0	13/07/2022 10:52	03/07/2022 12:01
	89834-1-BSD	BSD	89834-1-BSD	W	89834	192086	¢	03/07/2022 10:52	03/07/2022 20:06

1 S is star $S = \mathbb{R}$

QC Summary

Project Name Byrd Pork PSS Project No.: 22030402

Analytical Method Seq Number:	: SW-846 8270 E 192086			itrix: Wa				ep Metho Date Pro	ep: 03/0		
MB Sample Id:	89834-1-BLK		LCS Sample	e ld: 898	34-1-BKS		LCSE	D Sample	eld: 8983	4-1-BSD	
Parameter	MB Result	Spike Amount	LCS Result	LCS %Rec	LCSD Result	LCSD %Rec	Limits	%RPD	RPD Limit	Units	Flag
Acenaphthene	<0.2500	40.00	35.19	88	37.06	93	68-115	6	20	trg/L	
Acenaphthylene	<0.2500	40.00	35.14	88	37.60	94	63-129	7	20	ug/L	
Acetophenone	<1.000	40.00	36.80	92	35.81	90	67-129	2	20	ug/L	
Anthracene	<0.2500	40.00	35.98	90	36.30	91	72-126	1	20	ug/l,	
Atrazine	<2.000	40.00	19.95	50	20.29	51	30-136	2	20	ug/L	
Benzo(a)anthracene	<0.2500	40.00	39.53	99	38 65	97	65-125	2	20	ug/L	
Benzo(a)pyrene	<0.2500	40.00	42.91	107	43.57	109	59-118	2	20	ug/L	
Benzo(b)fluoranthene		40.00	39.02	98	41.05	103	45-133	5	20	ug/l.	
Benzo(g,h,i)perylene	<0 2500	40.00	41.55	104	41.25	103	31-153	1	20	ug/L	
Bonzo(k)fluoranthene		40.00	41.26	103	41.42	104	42-121	1	20	ug/L	
Biphenyl (Diphenyl)	<1.000	40.00	37.14	93	35.23	88	65-129	6	20	ug/l	
Butyl benzyl phthalate		40.00	41.44	104	40.39	101	72-129	3	20	ug/L	
bis(2-chloroethoxy) m		40.00	35.23	88	35 24	88	60 134	0	20	ug/L	
bis(2-chloroethyl) eth		40.00	38.12	95	38.47	96	55-128	1	20	ug/L	
bis{2-chloroisopropyi		40.00	38,95	97	38.53	96	43-125	1	20	បព្វ/ไ	
bis(2-ethylhexyl) phth		40.00	41.36	103	41.15	103	74-127	0	20	ug/L	
4-Bromophenylpheny		40.00	38.03	95	37.63	94	65-140	1	20	ug/L	
Di-n-butyl phihalate	<1.000	40.00	38.20	96	37.93	95	73-133	1	20	ug/L	
Carbazole	<1.000	40.00	35.63	89	35.76	89	47-150	0	20	ug/L	
Caprolactam	<2,000	40.00	36.62	92	35.85	90	61-120	2	20	ug/L	
4-Chloro-3-methyl ph		40.00	36.98	92	35.82	90	66-134	2	20	ug/L	
4-Chloroaniline	<1.000	40.00	33.85	85	33.59	84	55-124	1	20	ug/L	
2-Chloronaphthalene	<1.000	40.00	37.38	93	38.67	97	67-125	4	20	ug/L	
2-Chlorophenol	<1.000	40.00	35.85	90	35.59	89	62-129	1	20	ug/L	
4-Chlorophenyl Phen	-	40.00	37.55	94	40.04	100	63-134	6	20	ug/L	
Chrysone	<0.2500	40.00	37.78	94	37 24	93	72-121	1	20	ug/L	
Dibenz(a,h)Anthracer		40.00	41.56	104	42.30	106	42-138	2	20	ug/L	
Dibenzofuran	<1.000	40.00	35.59	89	39.00	98	69-132	10	20	ug/L	
3,3-Dichlorobenzidine		40.00	40.75	102	40.21	101	61-148	1	20	ug/L	
2,4-Dichlorophenol	<1.000	40.00	37.43	94	36 42	91	62-133	3	20	ug/L	
Diethyl phthafate	<1.0 0 0	40.00	35.36	88	39.39	98	71-126	11	20	ug/l.	
Dimethyl phthalate	<1.000	40.00	34.07	85	37.68	94	66-134	10	20	ug/L	
2,4-Dimethylphenol	<1.000	40.00	38.30	96	38 9 0	97	65-136	1	20	ug/L	
4,6-Dinitro-2-methyl p		40.00	38.63	97	39.36	98	47-159	1	20	ug/L	
2,4-Dinitrophenol	<5.000	40.00	35.21	88	36.93	92	29-155	4	20	ug/L	
2,4-Dinitrotoluene	<2.000	40.00	37.60	94	39.75	99	69-132	5	20	ug/L	
2,6-Dinitrotoluene	<2.000	40.00	35.68	89	39.83	100	67-134	12	20	ug/L	
Fluoranthene	<0.2500	40.00	37.79	94	36.71	92	73-130	2	20	ug/L	
Fluorene	<0.2500	40.00	35.96	90	39.18	98	70-121	9	20	ug/L	
Hexachlorobenzene	<1.000	40.00	38.83	97	38.91	97	65-133	0	20	ug/L	
Hexachlorobutadiene		40.00	38.22	96	38.91	97	63-125	1	20	ug/L	
Hexachlorocyclopenta		40.00	42.07	105	45.39	113	39-151	7	20	ug/L	
Hexachloroethane	<1.000	40.00	38.43	96	38.29	96	61-116	0	20	ug/L	
Indeno(1,2,3-c,d)Pyre		40.00	40.19	100	40.17	100	40-148	0	20	ug/L	
Isophorone	<1.000		42.86	107	41.32	103	60-125	4	20	ug/L	
2-Methylnaphthalene	<0.2500	40.00	35.37	88	34.74	87	61-128	1	20	ug/L	
2-Methyl phenol	<1.000	40.00	37.53	94	36.70	92	67-125	2	20	ug/L	
3&4-Methylphenol	<1.000		37.28	93	36.43	91	68-125	2	20	ug/L	
Naphthalene	<0.2500		34,78	87	33.51	84	64-121	4	20	սց/Լ	
2-Nitroaniline	<2.000		36.95	92	39.12	98	59-127	6	20	ug/L	
3-Nitroaniline	<2.000	40.00	37.84	95	38.92	97	55-142	2	20	ug/L	

 \mathbf{P}_{T} S and Do Seal a

QC Summary

Project Name Byrd Park

PSS Project No.: 22030402

··· ·· ··	0.0402											
Analytical Method	l: SW-846	58270 E						I	Prep Metho	od: SW:	3510C	
Seq Number;	192086			Mat	rix: Wat	er			Date Pro	əp: 03/0	7/22	
MB Sample Id:	89834-1	1-BLK	L	CS Sample	ld: 8983	34-1-DKS		LCS	SD Sample	eld: 898:	34-1-8SD	
Parameter		MB Result	Spike Amount	LCS Result	LCS %Rec	LCSD Result	LCSD %Rec	Limits	%RPD	RPD Limit	Units	Flag
4-Nitroaniline		<2.000	40.00	38,38	9 6	41.54	104	49-152	8	20	ug/L	
Nitrobenzene		<1.000	40.00	35.70	89	33.40	84	56-124	6	20	ug/L	
2-Nitrophenol		<1.000	40.00	37.50	94	36.40	91	58-136	3	20	ug/L	
4 Nitrophenol		<5.000	40.00	36.54	91	39.86	100	48-137	9	20	ug/L	
N-Nitrosadi+n-propyl	amine	<1.000	40.00	36.12	9 0	37.16	93	50-130	3	20	ug/L	
N-Nitrosodiphenylam	line	<1.000	40.00	35.88	90	36.15	90	56-140	0	20	ug/L	
Di-n-oclyl phthalate		<2.000	40.00	42.60	107	40.92	102	51-120	5	20	ug/L	
Pentachlorophenol		<2.000	40.00	37.09	93	36.73	92	59-136	1	20	սց/Լ	
Phenaothrene		<0.2500	40.00	34.86	87	36.08	90	72-121	3	20	ug/L	
Phenol		<1.000	40.00	35.92	90	36.60	92	63-118	2	20	ug/L	
Pyrene		<0.2500	40.00	38.93	97	38.13	95	72-123	2	20	ug/L	
Pyridine		<1.000	40.00	32.09	80	32.36	61	52-108	1	20	ug/L	
2,4,5-Trichloropheno	1	<1 000	40.00	35 41	89	37.27	93	65-132	4	20	ug/L	
2,4,6-Trichloropheno	ł	<1.000	40.00	34.77	87	37.09	93	64-128	7	20	ug/L	
Surrogate		MB %Rec	MB Flag	LCS Result	LCS Flag			_CSD Flag	Limits	Units		
2-Fluorobiphenyl		95		91			94		53-103	%		
2-Fluorophenol		90		83			83		56-104	%		
Nilrobenzene-d5		93		89			82		44-103	%		
Phenol-d6		94		89			89		47-108	%		
Terphenyl-D14		97		94			92		69-111	%		
2,4,6-Tribromopheno	I	85		90			95		42-118	%		

F = RPD exceeded the laboratory control limits X = Recovery of MS, MSD or both outside of QC Criteria H= Recovery of BS,BSD or both exceeded the laboratory control limits L = Recovery of BS,BSD or both befow the laboratory control limits

3-Nitroaniline

Server viter

 $\mathbf{S}_{\mathrm{SERV}}$

Project Name Byrd Park PSS Project No.: 22030402

Analytical Method: SW-846 8270 E

Analytical Method: SW-846 8270) E				
Seq Number: 192086		Mat	rix: Waler		
CCV Sample Id: CCV-01				Analyzed Date:	03/07/22 11:33
Parameter	Spike Amount	CCV Result	CCV %Rec	Limits	Units Flag
Acenaphthene	40000	39120	98	80-120	ug/L
Acenaphthylene	40000	40060	100	80-120	ug/L
Acelophenone	40000	41250	103	80-120	ug/L
Anthracene	40000	40060	100	80-120	ug/L
Atrazine	40000	39720	99	80-120	ug/L
Benzo(a)anthracene	40000	39680	99	80-120	ug/L
Benzo(a)pyrene	40000	45520	1 14	80-120	ug/L
Benzo(b)/luoranthene	40000	46000	115	80-120	ug/L
Benzo(g,h,i)perylone	40000	46630	117	80-120	ug/L
Benzo(k)fluoranthene	40000	43660	109	80-120	ug/L
Biphenyl (Diphenyl)	40000	38820	97	80-120	ug/L
Butyl benzyl phthalate	40000	42560	106	80-120	ug/L
bis(2-chloraethoxy) methane	40000	40670	102	80-120	ug/L
bis(2-chloraethyl) ether	40000	41920	105	80-120	ug/L
bis(2-chloroisopropyl) ether	40000	41320	103	80-120	ug/L
bis(2-ethylhexyl) phthalate	40000	43750	109	80-120	ug/L
4-Bromophenylphenyl ether	40000	44430	111	80-120	ug/L
Di-n-butyl phthalate	40000	41440	104	80-120	ug/L
Carbazole	40000	38490	96	80-120	ug/L
Caprolaciam	40000	39790	99	80-120	ug/L
4-Chioro-3-methyl phenol	40000	41810	105	80-120	ug/L
4-Chloroaniline	40000	38380	96	80-120	ug/L
2-Chloronaphthalene	40000	37920	95	80-120	ug/L
2-Chlorophenol	40000	42690	107	80-120	ug/L
4-Chlorophenyl Phenyl ether	40000	39540	99	80-120	ug/L
Chrysene	40000	40530	101	80-120	ug/L
Dibenz(a,h)Anthracene	40000	46800	117	80-120	ug/L
Dibenzofuran	40000	39800	100	80-120	ug/L
3,3-Dichlorobenzidine	40000	40400	101	80-120	ug/L
2,4-Dichlarophenol	40000	43390	108	80-120	ug/L
Diethyl phthalate	40000	39500	99	80-120	ug/L
Dimethyl phthalate	40000	40540	101	80-120	ug/L
2.4-Dimethylphenol	40000	40600	102	80-120	ug/L
4,6-Dinitro-2-methyl phenol	40000	45530	114	80-120	ug/L
2.4-Dinitrophenol	40000	43440	109	80-120	ug/L
2,4-Dinitrololuene	40000	42850	107	80-120	ug/L
2,6-Dinitrololuene	40000	41650	104	80-120	ug/L
Fluoranthene	40000	40660	102	80-120	ug/L
Fluorene	40000	37910	95	80-120	ug/L
Hexachlorobenzene	40000	41240	103	80-120	ug/L
Hexachlorobutadiene	40000	42250	106	80-120	ug/L
Hexachlorocyclopentadiene	40000	40720	102	80-120	ug/L
Hexachloroethane	40000	43050	108	80-120	ug/L
Indeno(1,2,3-c,d)Pyrene	40000	48450	121	80-120	ug/L X
Isophorone	40000	38840	97	80-120	ug/L
2-Methylnaphthalene	40000	39370	98	80-120	ug/L
2-Methyl phenol	40000	43190	108	80-120	ug/L
384-Melhylphenol	40000	42090	105	80-120	ug/L
Naphthalene	40000	39170	98	80-120	ug/L
2-Nitroaniline	40000	39250	98	80-120	ug/L
2 Million line	40000	20270	09	90 120	-9-

QC Summary

39370

40000

98

80-120

ug/L

P at s $S_{\rm esc}$ (10)

Sec. 1

QC Summary

Project Name Byrd Park PSS Project No.: 22030402

Analytical Method: SW-846 8270 E								
Seq Number: 192086		Mat	rix: Water					
CCV Sample Id: CCV-01				Analyzed Date: 03/07/22 11:33				
Parameter	Spike	ccv	CCV	Limits	Units	Flag		
	Amount	Result	%Rec			5		
4-Nitroaniline	40000	38840	97	80-120	ug/L			
Nitrobenzene	40000	40450	101	80-120	ug/L			
2-Nitrophenol	40000	45770	114	80-120	ug/L			
4-Nitrophenol	40000	41910	105	80-120	ug/l.			
N-Nitrosodi-n-propyl amine	40000	40950	102	80-120	ug/L			
N-Nitrosodiphenylamine	40000	39450	99	80-120	սց/Լ			
Di-n-octyl phihalale	40000	45400	114	80-120	սց/Ն			
Pentachlorophenol	40000	44480	111	80-120	ug/L			
Phenanthrene	40000	37850	95	80-120	ug/L			
Phenol	40000	40470	101	80-120	սց/ե			
Pyrene	40000	40980	102	80-120	ug/L			
Pyridine	40000	38690	97	80-120	ug/L			
2,4,5-Trichlorophenol	40000	42320	106	80-120	ug/L			
2,4,6-Trichlorophenol	40000	42420	106	80-120	ug/L			
Surrogate		CCV Result		Limits	Units	Flag		
2-Fluorobiphenyl		99		80-120	%			
2-Fluorophenol		103		80-120	%			
Nitrobenzene-d5		105		80-120	%			
Phenol-d6		101		80-120	%			
Terphenyl-D14		103		80-120	%			
2,4,6-Tribromophenol		110		80-120	%			

 $\mathbf{P}_{\mathrm{add}}$ $\mathbf{S}_{\mathrm{construction}}$ S. . . .

Project Name Byrd Pask PSS Project No.: 22030402

Analytical Method: SW-846 8270 E

Analytical Method: SW-846 8270 E					
Seq Number: 192049			rix: Solid		
Parent Sample Id: ICV-01		ICV Sample	1d: ICV-01	Analyzed Date:	03/04/22 16:34
Parameter	Spike Amount	iCV Result	ICV %Rec	Limits	Units Flag
Acenaphthene	40.00	39.58	99	70-130	mg/kg
Acenaphthylene	40.00	40.54	101	70-130	mg/kg
Acetophenone	40.00	41.27	103	70-130	mg/kg
Anthracene	40.00	40.43	101	70-130	mg/kg
Alrazine	40.00	41.07	103	70-130	nig/kg
Benzo(a)anthracene	40.00	40.76	102	70-130	mg/kg
Benzo(a)pyrene	40.00	46.45	116	70-130	mg/kg
Benzo(b)(luoranthene	40.00	45.26	113	70-130	mg/kg
Benzo(g,h,i)perylene	40.00	45.48	114	70-130	mg/kg
Benzo(k)fluoranthene	40.00	44.52	111	70-130	mg/kg
Biphenyl (Diphenyl)	40.00	38.80	97	70/130	mg/kg
Butyl benzyl phthalate	40.00	43.66	109	70 130	mg/kg
bis(2-chloroethoxy) methane	40.00	40.08	100	70-130	mg/kg
bis(2-chloroethyl) ether	40.00	41.88	105	70-130	mg/kg
bis(2-chloroisopropyl) ether	40.00	40.18	100	70-130	тgЖg
bis(2-ethylhexyl) phthalate	40.00	43.60	109	70-130	mg/kg
4-Bromophenylphenyl ether	40.00	44.38	111	70-130	mg/kg
Di-n-butyl phihalate	40.00	42.56	106	70-130	mg/kg
Carbazole	40.00	37.80	95	70-130	mg/kg
Caprolactam	40.00	37.96	95	70-130	mg/kg
4-Chloro-3-methyl phenol	40.00	41.92	105	70-130	mg/kg
4-Chloroaniline	40.00	38.97	97	70-130	mg/kg
2-Chloronaphthalene	40.00	39. 0 1	98	70-130	mg/kg
2-Chlorophenol	40.00	42.09	105	70-130	mg/kg
4-Chlorophenyl Phenyl ether	40.00	42.27	106	70-130	mg/kg
Chrysene	40.00	40.63	102	70-130	mg/kg
Dibenz(a,h)Anthracene	40.00	46.40	116	70-130	mg/kg
Dibenzofuran	40.00	40.27	101	70-130	mg/kg
3,3-Dichlorabenzidine	40.00	40.90	102	70-130	mg/kg
2,4-Dichlorophenol	40.00	43.49	109	70-130	mg/kg
Diethyl phthalate	40.00	42.64	107	70-130	mg/kg
Dimethyl phthalate	40.00	41.56	104	70-130	mg/kg
2.4-Dimethylphenol	40.00	39.12	98	70-130	mg/kg
4.6-Dinitro-2-methyl phenol	40.00	46.76	117	70-130	mg/kg
2,4-Dinitrophenol	40.00	44.12	110	70-130	mg/kg
2,4-Dinitrololuene	40.00	42.00	105	70-130	mg/kg
2,6-Dinitrololuene	40.00	42.89	107	70-130	ing/kg
Fluoranthene	4 0 .00	41.83	105	70-130	mg/kg
Ftuorene	40.00	39.93	100	70-130	mg/kg
Hexachlorobenzene	40.00	40.99	102	70-130	mg/kg
Hexachlorobutadiene	40.00	42.04	105	70-130	mg/kg
Hexachlorocyclopentadiene	40.00	45.22	113	70-130	mg/kg
Hexachloroethane	40.00	42.31	106	70-130	mg/kg
Indeno(1,2,3-c,d)Pyrene	40.00	47.66	119	70-130	mg/kg
Isophorone	40.00	38.52	96	70-130	mg/kg
2-Methylnaphthalene	40.00	40.60	102	70-130	mg/kg
2-Methyl phenol	40.00	42.25	106	70-130	mg/kg
384-Melhylphenol	40.00	41.42	104	70-130	mg/kg
Naphthalene	40.00	38.85	97	70-130	mg/kg
2-Nitroaniline	40.00	39.98	100	70-130	mg/kg
3-Nitroaniline	40.00	38.28	96	70-130	mg/kg

 $\mathbf{P} = \mathbf{v}$ Steveration S a as

QC Summary

Project Name Byod Park PSS Project No.: 22030402

Analytical Method: SW-846 8270 E Seg Number: 192049

Seq Number: 192049		Matr	ix: Solid		
Parent Sample Id: ICV-01		ICV Sample I		Analyzed Date:	03/04/22 16:34
Parameter	Spike Amount	ICV Result	ICV %Rec	Limits	Units Flag
4-Nitroaniline	40.00	38.94	97	70-130	mg/kg
Nitrobenzene	40.00	38.96	97	70-130	mg/kg
2-Nitrophenol	40.00	44.60	112	70-130	mg/kg
4-Nitrophenol	40.00	42.04	105	70-130	mg/kg
N-Nitrosodi-n-propyl amine	40.00	39.21	98	70-130	mg/kg
N-Nitrosodiphenylamine	40.00	41.48	104	70-130	mg/kg
Di-n-octyl phthalate	40.00	45.71	114	70-130	mg/kg
Pentachlorophenol	40.00	47.09	118	70-130	mg/kg
Phenanthrene	40.00	38.43	96	70-130	mg/kg
Phenot	40.00	39.23	98	70-130	mg/kg
Pyrone	40.00	40,23	101	70 130	mg/kg
Pyridine	40.00	37.46	94	70-130	mg/kg
2,4,5-Trichlorophenoi	40.00	42.36	106	70-130	mg/kg
2,4,6-Trichlorophenof	40.00	44.05	110	70-130	mg/kg
Surrogate		iCV Result		Limits Unit	s ≢lag
2-Fluorobiphenyl		106		70-130 %	
2-Fluorophenol		103		70-130 %	
Nitrobenzene-d5		103		70-130 %	
Phenol-d6		98		70-130 %	
Terphenyl-D14		104		70-130 %	
2,4,6 Tribromaphenol		113		70-130 %	

X = Recovery outside of QC Criteria



SAMPLE CHAIN OF CUSTODY/AGREEMENT FORM

www.phaseonline.com

PHASE SEPARATION SCIENCE, INC.

email: info@phaseonline.com

Michanie Hynes	CHOE LOO	Salisbury, MD		er#: 22030902	PAGE OF
SPACED MAR Rich Rhads *P	HONE NO.; (🍟			W=Onsking Wir 319=6round Wir WW=Waste Wir 0=0il	S-Soil L-Liquid SOL-Solid A-Air WI-Wide
EVAL Frhoads. jdbynese Steel	4U	548-5346	C SAMPLE	Preservetives THE	
SPHONEOT NAVE Byrd Park					
STER DEATION Snow Hill, MD	P.O.	NO. 013726	A COMP	୍ଦ୍ରିତ୍ୟ	
SAMPLERIAN E. Cross			NG= GRAB	\mathcal{O}	
LAB NO. *SAMPLE IDENTIFICATION	*DATE (SAMPLED)	*TIME MATRIX (SAMPLED) ISEE Codes!	S		REMARKS
<u>B-1</u>	_3 z_	4pm GW	16	×	
Z <u>B-3</u>	<u>}</u>	h		X	
3 <u>B-4</u> 4 B-8		·		X	
5 <u>B-10</u>	ł		 		
4 B-11		:	1	\mathbf{X}	
		······································	:		
· · · · · · · · · · · · · · · · · · ·		; 			
······		. <u></u>			
5) Federal System 1) Evan Cross C. C. 33	Time 22 3 pm	Fighter and		Requested TAT (One TAT per CCC)	Yes/losper/april
Relinquished By: (2)	Time	Hecercol By		Data Deliverables Required: COA_QC SUMM_OLP LIKEOTHER	LEPTER TES - Martin S. L. S. M.
$\frac{12221438X0198140860}{344}$ Relinguished By: (3) Date	tz 1100 Time	Received By:			UPS
	: #1145 : :			Special instructions:	
Relinquished By: (4) Date	Time	Received By:		DW COMPLIANCE - EDD FORMAT TYPE YES	

6630 Baltimore National Pike • Route 40 West • Baltimore, Maryland 21228 • (410) 747-8770 • (800) 932-9047 • Fax (410) 788-8723 The client (Client Name), by signing, or having client's agent sign, this "Sample Chain of Custody/Agreement Form", agrees to pay for the above requested services per the latest version of the Service Brochure or PSS-provided quotation including any and all attorney's or other services of collection becomersersed services and all attorney's or other services of collection becomersersed services. Plan Solvensia

Sample Receipt Checklist

Stellar.

Project Name: Byrd Park PSS Project No.: 22030402

Cfient Name	John D. Hynes & Associates		Received By	Marissa Ve	rtucci		
Disposal Date	04/08/2022		Date Received	03/04/2022	11:00:00 AM		
			Delivered By	UPS			
			Tracking No	1Z21438X01	98140860		
			Logged in By	Marissa Ve	rtucci		
Shipping Conta	iner(s)		33,				
No. of Coolers	1						
			lce	-	e Packs Used		
Custody Seal(s	s) Intact?	N/A	Temp (deg (Temp (deg C) 5.8			
Seal(s) Signed	/ Dated?	N/A	Temp Blank	Temp Blank Present No			
Documentation			Sampler Na	me <u>E.C</u>	ross		
COC agrees w	ith sample labels?	Yes	MD DW Cer	rt. N o. <u>N/A</u>			
Chain of Custo	dy	Yes					
Sample Contain	er		Custody Sea	al(s) Intact?	Not Applicable		
Appropriate for	Specified Analysis?	Yes	Seal(s) Sign	ed / Dated	Not Applicable		
Intact?		Yes	0001(0) 0191		not applicable		
Labeled and La	abels Legible?	Yes					
Holding Time			Total No. of	Samples Re	ceived 6		
All Samples Re	ceived Within Holding Time(s)?	Yes	Total No. of	Containers F	Received 6		
Preservation							
Total Metals			(pł		N/A		
Dissolved Meta	als, filtered within 15 minutes of co	ollectio	n (ph	1<2)	N/A		
Orthophosphor	us, filtered within 15 minutes of c	ollectic	on		N/A		
Cyanides			(p+	+>12)	N/A		
Sulfide			(pł	⊣> 9)	N/A		
	ld filtered), COD, Phenols			1<2)	N/A		
TOX, TKN, NH				1<2)	N/A		
,	OA Vials Rovd Preserved)		(pł	4<2)	N/A		
	ave zero headspace?				N/A		
•	d at least one unpreserved VOA v	/ial)			N/A		
524 VOC (Reve	d with trip blanks)		(pH	H<2)	N/A		

Comments: (Any "No" response must be detailed in the comments section below.)

For any improper preservation conditions, list sample ID, preservative added (reagent ID number) below as well as documentation of any client notification as well as client instructions. Samples for pH, chlorine and dissolved oxygen should be analyzed as soon as possible, preferably in the field at the time of sampling. Samples which require thermal preservation shall be considered acceptable when received at a temperature above freezing to 6°C. Samples that are hand delivered on the day that they are collected may not meet these criteria but shall be considered acceptable if there is evidence that the chilling process has begun such as arrival on ice.

Samples Inspected/Checklist Completed By:

Sec. The

Marissa Vertucci

Date: 03/04/2022

Date: 03/04/2022

PM Review and Approval:

W. K. Swepner Lynn Jackson Page 30 of 30

Version 1.000



SAMPLE CHAIN OF CUSTODY/AGREEMENT FORM

PHASE SEPARATION SCIENCE, IND.

i nunressarlin**e.com**

e di magarteenime.com

	Hypes	*OFFI		Salisby	~ MD			rder #: 22030402 PAGE OF			
D*CLIENT: Hynes *OFFICE LOC. Salisbury MD *PROJECT MGR: Rich Rhack *PHONE NO.: (410) 546 -6467							Matrix Codes: SW=Surface Wtr DW=Drinxing Wtr GW=Ground Wtr WW=Waste Wtr 0=0il S=Soil L=Liquid SOL=Solio A=Air WI=Wipe				
*PROJECT MGR: Rich Rhoals *PHONE NO.: (410) 546-6462 EMAIL: Frhoads.jdhynese Fax NO.: (410) 548-5346							SAMPL				
*PROJECT NAME: Byrd Park PROJECT NO .: 10-22-12							TYPE	E Method			
SITE LOCATION: Snow Hill, MD P.O. NO.: 013726							СОМ				
SAMPLER(S): E. Cross DW CERT NO.:							G =				
LAB NO.	*SAMPLE IDENTIFIC	ATION	*DATE (SAMPLED)	*TIME (SAMPLED)	MATRIX (See Codes)	R S			<s< td=""></s<>		
l	B-1		3 z	4pm	GW	l	G				
2	<u>B-3</u>					1					
<u>3</u> 4	<u></u>				-+						
$-\frac{1}{5}$	<u>B-8</u>										
4	<u>B-10</u> B-11										
Ŷ	<u>µ-0</u>		U	1	•	<u> _`</u>					
5											
Relinquished By: (1) Date Time Repeived By:						* Requested TAT (One TAT per COC) # of Coolers: * 5-Day 3-Day					
Lvan (3322		Received	> 			Next Day Emergency Other Custody Seat: Yes / Cos W	what		
				ay:	\leq		Data Deliverables Required: COA QC SUMM CLP LIKE OTHER	le- 5-80			
12 214 38 X 01 9814 0840 3/4/4 1/00				Special Instructions:							
Relinquish	ed By: (4)	Date	Time	Received E	By:			DW COMPLIANCE? EDD FORMAT TYPE STATE RESULTS REPORTE YES			

5630 Baltimore National Pike + Bouto 40 West + Baltimore, Maryland 21228 + (K10) 747-8770 (1801) 982 8047 + Yex (K10) 758-8782

The client (Client Name), by signing, or having client's agent sign, this "Sample Chain of Custody/Agreement Form", agrees to pay for the above requested services per the latest version of the Service Brochure or PSS-provided quotation including any and all attorney's or other reasonable fees if collection becomes necessary. * = REQUIRED



JOHN D. HYNES & ASSOCIATES, INC.

Geotechnical and Environmental Consultants Monitoring Well Installation Construction Inspection and Materials Testing

UNIFIED SOIL CLASSIFICATION SYSTEM

Major Divisions			Group Symbols	Typical Names	Laboratory Classification Criteria				
Coarse-grained soils (More than half of material is larger than No 200 sieve size)	ijon is ()	Clean gravels (Little or no fincs)	GW	Well-graded gravels, gravel-sand mix- tures, little or no fines	$C_{ir} = \frac{D\omega}{D_{1i}} \text{ greater than 4: } C_{e} = \frac{(D_{10})_2}{D_{1n} \times D_{en}} \text{ between 1 and 3}$				
	Cravels (More than half of conrse fraction is ∣ar⊈er than No 4 sieve size)	Clean (Little or	GP	Poorly graded gravels, gravel sand mix- tures, little or no fines	e size), coars uiríng dteal s	Not meeting all graduation requirements for GW			
		Gravels with fines (Appreciable amount of fines)	GM ⁿ u	- Silty gravels, gravel-sand-silt mixtures	strain-size eurre. Iller than No 200 sieve size), coarse GW, GP, SW, SP GM, GC, SM, SC Borderline cases requiring dual symhals"	Atterberg limits below "A" line or RI. less than 4 between 4 and 7 are border-			
		Gravels (Apprecial of fi	GC	Clayey gravels, gravel-sand-clay mix- tures	on grain-si maller than GW, GP, GM, GQ, Borderft	Atterberg limits above "A" dual symbols fine with PL greater than 7			
	Sands (More than Italf of coarse fraction is smaller than No 4 sieve size)	sands no fines)	sw	We)]-graded sands, gravelly sauds,	d gravel fr (fraction s vs:	$C_{n=} \frac{D\omega}{D_{10}}$ greater than 6; $C_{1=} \frac{(D\omega)}{D_{10} \times D_{24}}$ between 1 and 3			
		Clean sunds (Little or no fues)	\$P	Poorly graded sands, gravelly sands, little or no fines	of sand and ge of fines (ged as follor t t	Not meeting all graduation requirements for SW			
		Sands with fines (Appreciable amount of fines)	SM ^a u	- Silty spads, spad-silt mixtures	Determine percentages of sand and gravel from grain-size ourve. Depending on percentage of fines (fraction smaller than No 200 sieve size). coarse grained soils are classified as follows. Less than 12 percent More than 12 percent 5 to 12 percent 5 to 12 percent	Atterberg limits below "A" line or P.J. less than 4 Above "A" line with P.L. between 4 and 7 are barder-			
			sc	Clayey sands, sand-clay mixtures	Determin Depending grained so Less th More	Atterberg limits above "A" line with P.I. greater than 7			
Fine-grained soils (More than half material is smaller than No 200 sieve)	Silts and clays Liquid limit less than 50)		ML	Inorganic silts and very fine sands, rock flour, silty or clayey fine sands, or clayey silts with slight plasticity	Plasticity Chart				
			CL	Inorganic clays of low to medium plasticity, gravelly clays, sandy clays, silty clays, lean clays	50				
	2ĭ	(Liquid 1	OL	Organic silts and organic silty clays of low plasticity	x 40	СН			
	Silts and clays (Liquid limit greater than 50)		мн	Inorganic silts, micaceous or diatoma- ceous fine sandy or silry soils, elastic silts	asticity - 05 ity	CH and MH			
			СН	Inorganic clays of high plasticity, fat clays	20 -	CL CL-ML			
			он	Organic clays of medium to high plasticity, organic silts	00	ML and OL 10 20 30 40 50 60 70 80 90 100			
-	Highly organic soils e		Pt	Peat and other highly organic soils		Liquid Limit			



FIELD CLASSIFICATION SYSTEM FOR SOIL EXPLORATION

<u>NON-COHESIVE SOILS</u> (Silt, Sand, Gravel and Combinations)

DENSITY

PARTICLE SIZE IDENTIFICATION

Very Loose	- 5 blows/ft. or less	Boulders	 8 inch diameter or more
Loose	 6 to 10 blows/ft. 	Cobbles	- 3 to 8 inch diameter
Medium Dense	- 11 to 30 blows/ft.	Gravel	- Coarse - 1 to 3 inch
Dense	- 31 to 50 blows/ft.		- Medium - $1/2$ to 1 inch
Very Dense	 51 blows/ft. or more 		- Fine - 4.75 mm to 1/2 inch
		Sand	- Coarse - 2.0 mm to 4.75 mm
RELATIVE PROPORT	IONS		 Medium - 0.425 mm to 2.0 mm
Descriptive Term	Percent	Silt	 Fine - 0.075 mm to 0.425 mm - 0.075 mm to 0.002 mm
Trace	1 - 10		
Little	11 - 20		
Some	21 - 35		
And	36 - 50		

<u>COHESIVE SOILS</u> (Clay, Silt and Combinations)

PLASTICITY

CONSISTENCY

Degree of Plasticity Very Soft - 3 blows/ft. or less Plasticity Index Soft - 4 to 5 blows/ft. Medium Stiff - 6 to 10 blows/ft. None to Slight 0 - 4- 11 to 15 blows/ft. 5 - 7 Stiff Slight Very Stiff - 16 to 30 blows/ft. Medium 8 - 22 Hard - 31 blows/ft, or more High to Very High over 22

Classification on logs are made by visual inspection of samples unless a sample has been subjected to laboratory classification testing.

<u>Standard Penetration Test</u> - Driving a 2.0 " O.D., $1^{-3/8"}$ I.D., splitspoon sampler a distance of 1.0 foot into undisturbed soil with a 140 pound hammer free falling a distance of 30.0 inches. It is customary to drive the spoon 6 inches to seat into undisturbed soil, then perform the test. The number of hammer blows for seating the spoon and making the test are recorded for each 6 inches of penetration on the drill log (Example - 6/8/9). The standard penetration test value (N - value) can be obtained by adding the last two figures (i.e. 8 + 9 = 17 blows/ft.). (ASTM D-1586)

<u>Strata Changes</u> - In the column "Soil Descriptions," on the drill log, the horizontal lines represent strata changes. A solid line (---) represents an actually observed change, a dashed line (---) represents an estimated change.

<u>Groundwater</u> - Observations were made at the times indicated. Porosity of soil strata, weather conditions, site topography, etc. may cause changes in the water levels indicated on the logs.

32185 Beaver Run Drive • Salisbury, Maryland 21804 410-546-6462 • Fax 410-548-5346

Important Information about This Geotechnical-Engineering Report

Subsurface problems are a principal cause of construction delays, cost overruns, claims, and disputes.

While you cannot eliminate all such risks, you can manage them. The following information is provided to help.

Geotechnical Services Are Performed for Specific Purposes, Persons, and Projects

Geotechnical engineers structure their services to meet the specific needs of their clients. A geotechnical-engineering study conducted for a civil engineer may not fulfill the needs of a constructor — a construction contractor — or even another civil engineer. Because each geotechnical- engineering study is unique, each geotechnical-engineering report is unique, prepared solely for the client. No one except you should rely on this geotechnical-engineering report without first conferring with the geotechnical engineer who prepared it. And no one — not even you — should apply this report for any purpose or project except the one originally contemplated.

Read the Full Report

Serious problems have occurred because those relying on a geotechnical-engineering report did not read it all. Do not rely on an executive summary. Do not read selected elements only.

Geotechnical Engineers Base Each Report on a Unique Set of Project-Specific Factors

Geotechnical engineers consider many unique, project-specific factors when establishing the scope of a study. Typical factors include: the client's goals, objectives, and risk-management preferences; the general nature of the structure involved, its size, and configuration; the location of the structure on the site; and other planned or existing site improvements, such as access roads, parking lots, and underground utilities. Unless the geotechnical engineer who conducted the study specifically indicates otherwise, do not rely on a geotechnical-engineering report that was:

- not prepared for you;
- not prepared for your project;
- · not prepared for the specific site explored; or
- completed before important project changes were made.

Typical changes that can erode the reliability of an existing geotechnical-engineering report include those that affect:

- the function of the proposed structure, as when it's changed from a parking garage to an office building, or from a lightindustrial plant to a refrigerated warehouse;
- the elevation, configuration, location, orientation, or weight of the proposed structure;
- the composition of the design team; or
- project ownership.

As a general rule, *always* inform your geotechnical engineer of project changes—even minor ones—and request an assessment of their impact. Geotechnical engineers cannot accept responsibility or liability for problems that occur because their reports do not consider developments of which they were not informed.

Subsurface Conditions Can Change

A geotechnical-engineering report is based on conditions that existed at the time the geotechnical engineer performed the study. Do not rely on a geotechnical-engineering report whose adequacy may have been affected by: the passage of time; man-made events, such as construction on or adjacent to the site; or natural events, such as floods, droughts, earthquakes, or groundwater fluctuations. Contact the geotechnical engineer before applying this report to determine if it is still reliable. A minor amount of additional testing or analysis could prevent major problems.

Most Geotechnical Findings Are Professional Opinions

Site exploration identifies subsurface conditions only at those points where subsurface tests are conducted or samples are taken. Geotechnical engineers review field and laboratory data and then apply their professional judgment to render an opinion about subsurface conditions throughout the site. Actual subsurface conditions may differ — sometimes significantly — from those indicated in your report. Retaining the geotechnical engineer who developed your report to provide geotechnical-construction observation is the most effective method of managing the risks associated with unanticipated conditions.

A Report's Recommendations Are Not Final

Do not overrely on the confirmation-dependent recommendations included in your report. Confirmationdependent recommendations are not final, because geotechnical engineers develop them principally from judgment and opinion. Geotechnical engineers can finalize their recommendations only by observing actual subsurface conditions revealed during construction. The geotechnical engineer who developed your report cannot assume responsibility or liability for the report's confirmation-dependent recommendations if that engineer does not perform the geotechnical-construction observation required to confirm the recommendations' applicability.

A Geotechnical-Engineering Report Is Subject to Misinterpretation

Other design-team members' misinterpretation of geotechnical-engineering reports has resulted in costly

problems. Confront that risk by having your geotechnical engineer confer with appropriate members of the design team after submitting the report. Also retain your geotechnical engineer to review pertinent elements of the design team's plans and specifications. Constructors can also misinterpret a geotechnical-engineering report. Confront that risk by having your geotechnical engineer participate in prebid and preconstruction conferences, and by providing geotechnical construction observation.

Do Not Redraw the Engineer's Logs

Geotechnical engineers prepare final boring and testing logs based upon their interpretation of field logs and laboratory data. To prevent errors or omissions, the logs included in a geotechnical-engineering report should *never* be redrawn for inclusion in architectural or other design drawings. Only photographic or electronic reproduction is acceptable, *but recognize that separating logs from the report can elevate risk.*

Give Constructors a Complete Report and Guidance

Some owners and design professionals mistakenly believe they can make constructors liable for unanticipated subsurface conditions by limiting what they provide for bid preparation. To help prevent costly problems, give constructors the complete geotechnical-engineering report, but preface it with a clearly written letter of transmittal. In that letter, advise constructors that the report was not prepared for purposes of bid development and that the report's accuracy is limited; encourage them to confer with the geotechnical engineer who prepared the report (a modest fee may be required) and/ or to conduct additional study to obtain the specific types of information they need or prefer. A prebid conference can also be valuable. Be sure constructors have sufficient time to perform additional study. Only then might you be in a position to give constructors the best information available to you, while requiring them to at least share some of the financial responsibilities stemming from unanticipated conditions,

Read Responsibility Provisions Closely

Some clients, design professionals, and constructors fail to recognize that geotechnical engineering is far less exact than other engineering disciplines. This lack of understanding has created unrealistic expectations that have led to disappointments, claims, and disputes. To help reduce the risk of such outcomes, geotechnical engineers commonly include a variety of explanatory provisions in their reports. Sometimes labeled "limitations," many of these provisions indicate where geotechnical engineers' responsibilities begin and end, to help others recognize their own responsibilities and risks. *Read* these provisions closely. Ask questions. Your geotechnical engineer should respond fully and frankly.

Environmental Concerns Are Not Covered

The equipment, techniques, and personnel used to perform an environmental study differ significantly from those used to perform a geotechnical study. For that reason, a geotechnicalengineering report does not usually relate any environmental findings, conclusions, or recommendations; e.g., about the likelihood of encountering underground storage tanks or regulated contaminants. Unanticipated environmental problems have led to numerous project failures. If you have not yet obtained your own environmental information, ask your geotechnical consultant for risk-management guidance. Do not rely on an environmental report prepared for someone else.

Obtain Professional Assistance To Deal with Mold

Diverse strategies can be applied during building design, construction, operation, and maintenance to prevent significant amounts of mold from growing on indoor surfaces. To be effective, all such strategies should be devised for the express purpose of mold prevention, integrated into a comprehensive plan, and executed with diligent oversight by a professional mold-prevention consultant. Because just a small amount of water or moisture can lead to the development of severe mold infestations, many mold- prevention strategies focus on keeping building surfaces dry. While groundwater, water infiltration, and similar issues may have been addressed as part of the geotechnical- engineering study whose findings are conveyed in this report, the geotechnical engineer in charge of this project is not a mold prevention consultant; none of the services performed in connection with the geotechnical engineer's study were designed or conducted for the purpose of mold prevention. Proper implementation of the recommendations conveyed in this report will not of itself be sufficient to prevent mold from growing in or on the structure involved.

Rely, on Your GBC-Member Geotechnical Engineer for Additional Assistance

Membership in the Geotechnical Business Council of the Geoprofessional Business Association exposes geotechnical engineers to a wide array of risk-confrontation techniques that can be of genuine benefit for everyone involved with a construction project. Confer with you GBC-Member geotechnical engineer for more information.



8811 Colesville Road/Suite G106, Silver Spring, MD 20910 Telephone: 301/565-2733 Facsimile: 301/589-2017 e-mail: Info@geoprofessional.org www.geoprofessional.org

Copyright 2015 by Groprofessional Business Association (GBA). Duplication, reproduction, or copying of this document, or its contents, in whole or in part, by any means whistoever, is sintely prohibited, except with GBA's specific written permission. Excepting, quoling, or otherwise artacting wording from this document is permitted only with the express written permission of GBA, and only for purposes of scholarly research or book review. Only members of GBA may use this document as a complement to or as an element of a georechnical-engineering report. Any other firm, individual, or other entity that so uses this document without being a GBA member could be commiting negligent or intentional (fraudulent) misrepresentation.

